
(L.S.)



THE

NEW ZEALAND GAZETTE.

Published by Authority.

WELLINGTON. THURSDAY, NOVEMBER 16, 1899.

Land set apart for State Forest Purposes in the Land District of Taranaki.

RANFURLY, Governor. By his Deputy ROBERT STOUT. A PROCLAMATION.

A PROCLAMATION. BY virtue and in exercise of the powers and authorities rested in me by "The New Zealand State Forests Act, 1885," and of every other power and authority enabling me in that behalf, I, Uchter John Mark, Earl of Ranfurly, the Governor of the Colony of New Zealand, by and with the advice and consent of the Executive Council of the Schedule hereto, forming part of the Crown lands in New Zealand, as and for State forests within the provisions of the said Act.

SCHEDULE. TARANAKI LAND DISTRICT.

Locality.		Section.	Block.	Are	a .	
- 1 0 D			***	А.	R.	P.
Taurakawa S.D.	••	1	VI.	0 400	^	^
"	••	1	X.	2,465	0	0
"	••	$egin{array}{c} 1 \\ 2 \\ 2 \\ 2 \\ 3 \\ 4 \end{array}$	XI.			
"	••	2	VII.	0.004	•	~
"	• •	2	XI.	2,294	0	0
"	••	2	XII.)	1 000	~	~
"	••	3	X.	1,990	0	0
"	••	4	XI.	4,880	0	0
"	••	4 5 5 7 7 8 8 8 8 9	$\mathbf{x}\mathbf{v}$.	.,	-	
"	••	5	\mathbf{X} .	0 000		~
"	••	5	XIII.	3,060	0	0
"	••	5	XIV.			
"	••	7	XIV.	3,857	0	0
"	•••	7	XV.	-,		-
"	••	8	XII.		~	
"	••	8	XV.	2,570	0	0
"	••	8	XVI.			
"	••	9	XIV.		-	
Kapara S.D.	••	9	I.	4,175	0	0
"	••	9	II.			
"	• •	10	III.	1,365	0	0
Taurakawa S.D.	••	• 11	XV.			
"	• •	11	XVI.	3,870	0	0
Kapara S.D.		11	III.	0,010	0	U.
"	••	11	IV.			
Taurakawa S.D.	••	12	XIII.	4,514	0	C
"	• •	12	XIV.	4,014	v	,

Given under the hand of His Excellency the Right Honourable Uchter John Mark, Earl of Ranfurly; Knight Commander of the Most Distinguished Knight Commander of the Most Distinguished Order of Saint Michael and Saint George; Governor and Commander-in-Chief in and over Her Majesty's Colony of New Zealand and its Dependencies; and issued under the Seal of the said Colony, at the Government House, at Wel-lington, this thirteenth day of November, in the year of our Lord one thousand eight hundred and ninety-nine. year of our _____ and ninety-nine. WM. HALL-JONES,

For Commissioner of State Forests.

Approved in Council. ALEX. WILLIS,

(L.S.)

Clerk of the Executive Council.

GOD SAVE THE QUEEN !

Declaring a State Forest in the Land District of Canterbury.

RANFURLY, Governor. By his Deputy,

ROBERT STOUT.

A PROCLAMATION.

A PROCLIAMATION. BY virtue and in exercise of the powers and authorities Act, 1885," and of every other power and authority enabling me in that behalf, I, Uchter John Mark, Earl of Ranfurly, the Governor of the Colony of New Zealand, by and with the advice and consent of the Executive Council of the said colony, do hereby set apart the forest land described in the Schedule hereto, forming part of the Crown lands in New Zealand, as and for a State forest within the provisions of the said Act.

SCHEDULE.

SCHEDULE. ALL the forest land in that part of Runs Nos. 12 and 18, Amuri County, Canterbury Land District, bounded towards the east by Run No. 20; towards the south generally by Sections Nos. 73, 78, 79, 7, and 8, Tekoa Survey District, and the northern boundary-line of the last-mentioned sec-tion produced in a westerly direction for a distance of 200 chains; thence towards the west by a right line running due north to Run No. 16; and thence towards the north and north-east by said Run No. 16.

Given under the hand of His Excellency the Right Honourable Uchter John Mark, Earl of Ranfurly; Knight Commander of the Most Distinguished Order of Saint Michael and Saint George; Governor and Commander-in-Chief in and over Her Majesty's Colony of New Zealand and its Demonstration and internet when the Sach of the Her Majesty's Colony of New Zealand and its Dependencies; and issued under the Seal of the said Colony, at the Government House, at Wellington, this thirteenth day of November, in the year of our Lord one thousand eight hundred and ninety-nine. WM. HALL-JONES, For Commissioner of State Forests.

Approved in Council. ALEX. WILLIS,

Clerk of the Executive Council. GOD SAVE THE QUEEN !

Excepting Land from Operation of Section 117 of "The Native Land Court Act, 1894."

RANFURLY, Governor. By his Deputy ROBERT STOUT.

ORDER IN COUNCIL.

At the Government House, at Wellington, this thirteenth day of November, 1899.

Present:

HIS EXCELLENCY THE GOVERNOR IN COUNCIL.

HIS EXCELLENCY THE GOVERNOR IN COUNCIL. WHEREAS by section four of "The Native Land Laws Amendment Act, 1895," it is enacted that the Governor may, by Order in Council, except from the operation of section one hundred and seventeen of "The Native Land Court Act, 1894" (hereinafter called "the said Act"), for a limited period or otherwise, and either generally or for such purposes and subject to such restrictions as shall Act "), for a limited period or otherwise, and either generally or for such purposes and subject to such restrictions as shall be in such Order specified, any land, wheresoever situate, which is for the time being subject to the operation of the said section, or any interest therein or right over the same, or may in like manner make such exception in favour exclusively of any lessee or other person who has been bonâ fide in occupation of and has made improvements on such land or has naid money to Native owners for lass or purland, or has paid money to Native owners for lease or pur-ohase thereof, prior to the passing of the said Act: Provided that no Order in Council under the provisions of this section

chase thereof, prior to the passing of the said Act: Provided that no Order in Council under the provisions of this section shall take effect until after the expiration of two months from the date of the publication thereof in the *Gazette*: Provided also that every alienation under the provisions of this sec-tion shall be confirmed by the Court in terms of section fifty-three of the said Act: Now, therefore, His Excellency the Governor of the Colony of New Zealand, in pursuance and exercise of the power and authority conferred by section four of "The Native Land Laws Amendment Act, 1895," and by and with the advice and consent of the Executive Council of the said colony, doth hereby except from the operation of section one hundred and seventeen of "The Native Land Court Act, 1894," for the purpose of alienation by way of lease, all that block or parcel of land, situate in the Provincial District of Wellington, containing one hundred and forty acres, more or less, known as Ruatangata No. 1c No. 3, and being the land comprised in a partition order of the Native Land Court, dated the twenty-seventh day of August, one thousand eight hundred and ninety-seven, in favour of Karena te Manaotawhaki. ALEX. WILLIS, Cleark of the Executive Council

ALEX. WILLIS, Clerk of the Executive Council.

Authorising Native to mortgage Land under Section 6 of "The Native Land Laws Amendment Act, 1897."

RANFURLY, Governor. By his Deputy,

ROBERT STOUT.

ORDER IN COUNCIL.

At the Government House, at Wellington, this thirteenth day of November, 1899.

Present: HIS EXCELLENCY THE GOVERNOR IN COUNCIL.

HIS EXCELLENCY THE GOVERNOB IN COUNCIL. WHEREAS by section six of "The Native Land Laws Amendment Act, 1897," it is enacted that the Governor may, by Order in Council, authorise any Native owning land in severalty to mortgage such land to any lending department of the Government, and that in such case the mortgage shall operate in all respects as if the mortgagor were other than a Native, and accordingly none of the restrictions, limitations, or provisions of "The Native Land Court Act, 1894," or any other Act affecting Native lands, or lands owned or held by Natives, shall apply, any-thing in any such Act to the contrary notwithstanding:

And whereas Hoeroa Tiopira, of Utiku, in the Provincial District of Wellington. in the Colony of New Zealand, being the owner in severalty of the block or parcel of land men-tioned and particularised in the Schedule hereto, has applied to be allowed to mortgage the said block of land: And whereas, by certificate bearing date the fifteenth day of August, one thousand eight hundred and ninety-nine, under the hand of Robert Ward, Esquire, a Judge of the Native Land Court of New Zealand, and the seal of the said Court, it was certified that the said Hoeroa Tiopira possesses, irrespective of the land proposed to be mortgaged, other land sufficient for his maintenance: Now, therefore, His Excellency the Governor of the Colony of New Zealand, in pursuance and exercise of the powers and authorities conferred by the Act aforesaid, and by and with the advice and consent of the Executive Council of the said colony, doth hereby authorise the said Hoeroa Tiopira to mortgage the land set out in the Schedule hereto to a lending department of the Government as afore-seid

hereto to a lending department of the Government as aforesaid.

SCHEDULE.

ALL that piece or parcel of land, situate in the Provincial District of Hawke's Bay, known as Pukehamoamoa A, containing 742 acres 2 roods, more or less, being the whole of the land comprised in a partition order of the Native Land Court, dated the 17th day of December, 1897, in favour of Hoeroa Tiopira. ALEX. WILLIS, Clerk of the Executive Council.

Altering Date of Election of Councillors, and of Annual Meeting, Hobson County.

RANFURLY, Governor. By his Deputy.

ROBERT STOUT.

ORDER IN COUNCIL.

At the Government House, at Wellington, this thirteenth day of November, 1899.

Present:

HIS EXCELLENCY THE GOVERNOR IN COUNCIL.

HIS EXCELLENCY THE GOVERNOR IN COUNCIL. WHEREAS by "The Counties Act, 1886" (hereinafter termed "the said Act"), it is provided that the general election of members of the various County Councils throughout the colony shall be held on the second Wednes-day in November, and that the said Councils shall hold an annual meeting on the fourth Wednesday in November: And whereas it is expedient to extend the time for holding such election and such annual meeting as hereinafter men-tioned. tioned:

Now, therefore, His Excellency Uchter John Mark, Earl of Ranfurly, the Governor of the Colony of New Zealand, in exercise of the powers and authorities vested in him by section three hundred and twenty two of the said Act, and of all other powers in any wise enabling him in this behalf, and acting by and with the advice and consent of the Executive Council of the said colony, doth hereby extend the time for holding the general election of Councillors for the Ridings of Aratapu, Kopuru, Kaihu, Dargaville, and Tangowahine, in the County of Hobson; and doth hereby order and declare that in the aforesaid ridings the said general election shall be held and take place on Saturday, the twenty-fifth day of November, one thousand eight hundred and ninety-nine; and doth further order and de-clare that the annual meeting of the Council of the said County of Hobson shall be held on Saturday, the second day of December, one thousand eight hundred and ninety-nine. ALEX. WILLIS, Clerk of the Executive Council.

Clerk of the Executive Council.

Auckland Provincial Industrial Association incorporated under "The Industrial Societies Act, 1883."

RANFURLY, Governor. By his Deputy,

ROBERT STOUT.

ORDER IN COUNCIL.

At the Government House, at Wellington, this thirteenth day of November, 1899.

Present:

HIS EXCELLENCY THE GOVERNOR IN COUNCIL.

The Excellency the Governor in Courch. The exercise of the powers and authorities vested in him by "The Industrial Societies Act, 1883," His Excel-lency the Governor of the Colony of New Zealand, by and with the advice and consent of the Executive Council of the said colony, doth hereby incorporate the members of the Auckland Provincial Industrial Association into a body corporate under the said Act, by the style and title of "The Auckland Provincial Industrial Association."

ALEX. WILLIS,

Clerk of the Executive Council.

Amending Dues and Rates to be charged for the Use of Russell Wharf.

RANFURLY, Governor. By his Deputy. ROBERT STOUT.

ORDER IN COUNCIL.

At the Government House, at Wellington, this thirteenth day of November, 1899.

Present: HIS EXCELLENCY THE GOVERNOR IN COUNCIL.

HIS EXCELENCY THE GOVERNOR IN COURCH. WHEREAS it is provided by section four of "The Harbours Act Amendment Act, 1879," that the power granted to the Governor in Council by the seventeenth sec-tion of "The Harbours Act, 1878," in respect of prescribing what dues and rates may be charged on wharves vested in local bodies may be exercised from time to time as occasion may require, and shall not be limited as in the said section is provided. And whereas the management of the Bussel may require, and shall not be limited as in the said section is provided: And whereas the management of the Russell Wharf was, by Order in Council dated the eleventh day of March, one thousand eight hundred and eighty-five, vested in the Bay of Islands County Council: And whereas by Order in Council of the same date certain dues and rates were prescribed for the said wharf: And whereas it is expedient to amend the dues and rates to be charged for the use of the said wharf:

expedient to amend the dues and rates to be charged for the use of the said wharf: Now, therefore, I, Uchter John Mark, Earl of Ranfurly, the Governor of the Colony of New Zealand, by and with the advice and consent of the Executive Council of the said colony, and in pursuance and exercise of the power and authority granted to me by section seventeen of "The Harbours Act, 1878," section four of "The Harbours Act Amendment Act, 1879," and of all other powers and autho-rities enabling me in that behalf, do hereby declare that after the date of this Order in Council dues shall not be charged on manures which are landed on or shipped from charged on manures which are landed on or shipped from the said wharf.

ALEX. WILLIS. Clerk of the Executive Council.

Terms and Conditions of Village-homestead Allotments in Hawke's Bay.

> RANFURLY, Governor. By his Deputy, ROBERT STOUT.

ORDER IN COUNCIL.

At the Government House, at Wellington, this thirteenth day of November, 1899.

Present:

HIS EXCELLENCY THE GOVERNOR IN COUNCIL.

WHEREAS by the one-hundred-and-sixty-ninth sec-tion of "The Land Act, 1892," it is enacted that the Governor in Council may fix the terms and conditions the Governor in Council may fix the terms and conditions upon which the lands in any village settlement shall be disposed of, subject as in the said section is provided: And whereas by a Proclamation made under the said Act on the twenty-eighth day of September, one thousand eight hundred and ninety-nine, and published in the New Zealand Gazette on the fifth day of October, one thousand eight hun-hundred and ninety-nine, the lands described in the First Schedule hereto have been set apart under the said Act and declared open for lease as village settlements, and it is ex-pedient to fix the terms and conditions upon which the said lands shall be disposed of:

pedient to fix the terms and conditions upon which the said lands shall be disposed of: Now, therefore, His Excellency the Governor of the Colony of New Zealand, in pursuance and exercise of the powers and authorities conferred by the said Act, and by and with the advice and consent of the Executive Council of the said colony, doth hereby fix the terms and con-ditions on which the lands mentioned in the First Schedule hereto shall be disposed of by way of lease in perpetuity, and which said terms and conditions are set forth in the Second Schedule hereto, and also doth direct that the lands shall be leased as village-homestead allotments only.

FIRST SCHEDULE. HAWKE'S BAY LAND DISTRICT. First-class Land.

Locality.		Section.	Block.	Area.	Yearly Rent.		
Woodville S.D.	•••	7	IV.	A. R. P. 1 3 39	£ s. d. 0 13 0*		
Motu Village ″	••	$\begin{array}{c} 14 \\ 16 \end{array}$	••	$50 \ 0 \ 0 \ 50 \ 0 \ 0$	$ \begin{array}{ccccccccccccccccccccccccccccccccc$		
"	••	17		50 0 0	2 0 0		

SECOND SCHEDULE.

TERMS AND CONDITIONS OF LEASE.

TERMS AND CONDITIONS OF LEASE. 1. THE lands enumerated above are first-class lands, and are divided into village-homestead allotments, open for selection on lease in perpetuity under the provisions of "The Land Act, 1892" (hereinafter referred to as "the said Act "). 2. The day on which the lands shall be open for selection

shall be Friday, the 12th day of January, 1900. 3. The rentals stated shall be the prices at which the lands shall be open for selection.

4. Applications for leases shall be made in manner as pro-vided in Part I. of the said Act; and all such applications shall be made to the Commissioner of Crown Lands, Napier; and leases will be issued in accordance with the provisions of Part I. aforesaid.

Napler, and leases will be institut in accordance with the provisions of Part I. aforesaid.
5. Each applicant shall state his or her residence, occupation, and condition in life (namely, whether married or single), and will be required to make the declaration prescribed in Schedule C of the said Act.
6. Each applicant shall pay the first half-year's rent, together with the lease and registration-fee, and the valuation for improvements, immediately the application has been approved or declared successful at the ballot.
7. All rents must be paid half-yearly, in advance, on the 1st days of January and July in each year, as provided in section 157 of the said Act; and the first half-year's rent is payable as before provided.
8. No lessee shall apply for or hold more than one allot-

8. No lessee shall apply for or hold more than one allot-ment, and such allotment shall be held for his or her sole use and benefit, and not for the use or benefit of any other person whomsoever. No married woman shall be eligible as a selector; but this provision shall not apply to any married woman who may become a transferee under a will or by virtue of an intestacy.

will or by virtue of an intestacy. 9. Improvements and residence on the land comprised in each lease shall be as provided in Part III. of the said Act. The provisions of section 144, and all other provisions of the said Act with respect to substantial improvements, shall apply accordingly to lessees under these regulations. The provisions of section 141, and all other provisions of the said Act in respect of compulsory residence, shall apply accordingly to lessees under these regulations

said Act in respect of compulsory residence, shall apply accordingly to lessees under these regulations. 10. No lessee shall subdivide, sublet, or transfer the land held by him under these regulations, except under and subject to the provisions of Part I. of the said Act. 11. All the provisions of the said Act, so far as applicable,

11. All the provisions of the said Act, so far as applicable, shall extend and apply to the lands affected by these regula-tions, and to the applications and leases to be made and issued thereunder, and generally to the interests created, and the persons whose rights, liabilities, or interests are thereby affected; and the mention of any particular pro-vision of the said Act shall not be deemed to exclude any other provision of the said Act applicable to the particular C9.Se

ALEX. WILLIS, Clerk of the Executive Council.

Terms and Conditions of Sale and Lease of Village Allot-ments in Canterbury.

RANFURLY, Governor.

By his Deputy,

ROBERT STOUT. ORDER IN COUNCIL.

At the Government House, at Wellington, this thirteenth day of November, 1899.

Present:

HIS EXCELLENCY THE GOVERNOR IN COUNCIL.

HIS EXCELLENCY THE GOVERNOR IN COUNCIL. WHEREAS by the one-hundred-and-sixty-ninth section of "The Land Act, 1892," it is enacted that the Governor in Council may fix the terms and conditions upon which the lands in any village settlement shall be disposed of, subject as in the said section is provided: And whereas by a Proclamation made under the said Act on the tenth day of October, one thousand eight hundred and ninety-nine. and published in the New Zealand Gazette on the nine-teenth day of October, one thousand eight hundred and ninety-nine, the lands described in the First Schedule hereto have been set apart under the said Act and declared open for sale or lease as village settlements, and it is ex-pedient to fix the terms and conditions upon which the said pedient to fix the terms and conditions upon which the said lands shall be disposed of :

lands shall be disposed of: Now, therefore, His Excellency the Governor of the Colony of New Zealand, in pursuance and exercise of the powers and authorities conferred by the said Act, and by and with the advice and consent of the Executive Council of the said colony, doth hereby fix the terms and conditions on which the lands mentioned in the First Schedule hereto shall be disposed of, at the option of the applicant, either for cash, for occupation with right of purchase, or on lease in per-petuity, to be the terms and conditions set forth in the Second Schedule hereto.

FIRST SCHEDULE.

CANTERBURY LAND DISTRICT .- AROWHENUA VILLAGE SETTLEMENT.

First-class Land.

County.	District.	Section.	Block.	Ares.	Ca	sh Price.	of Pu	n with Right rchase: per Cent.	Lease in 1	Perpetuity: per Cent.
Coully.					Per Acr	e. Total Pric	Bent per Acre.	Half-yearly Rent.	Bent per Acre.	Half-yearly Rent.
eraldine	Arowhenua	771 773	II.	A. R. P. 0 1 0 0 1 0	£ s. 32 0 32 0	d. £ s. d 0 8 0 0 0 8 0 0	$\begin{array}{cccccccccccccccccccccccccccccccccccc$	0 4 0 0 4 0	$\begin{array}{cccccccccccccccccccccccccccccccccccc$	0 3 3
" ···	"	805	"	$ \begin{array}{c} 0 & 1 & 0 \\ 0 & 1 & 11 \end{array} $	32 0 32 0	0 10 4 0			1 5 7.2	

These sections are situated near the eastern end of the Arowhenua Village Settlement, in the vicinity of the Tauma-takahu Stream, at a distance of about a mile to the eastward of the Temuka Railway-station, and are suitable for resi-dential and garden purposes. The lands are weighted with valuations for improvements, consisting of boundary-fencing, as follows: Lot 771, 6s.; Lot 773, 6s. These sums must be paid by the successful applicants before being admitted to possession of the lands. Selectors are limited to 1 acre in the settlement.

SECOND SCHEDULE.

1. The lands enumerated in the First Schedule hereto are first-class lands. 2. The lands in the First Schedule are village allotments,

2. The lands in the First Schedule are village allotments, open at the option of the applicant either for purchase for cash, for selection for occupation with right of purchase, or on lease in perpetuity, under the provisions of "The Land Act, 1892" (hereinafter referred to as "the said Act").
 3. The day on which the said lands shall be open for application shall be Thursday, the 18th day of January, 1900.
 4. The price and rental stated in the First Schedule shall be the refer to head the land shall be open for application.

4. The price and rental stated in the First Schedule shall
be the price at which the land shall be open for application.
5. Applications shall be made in manner as provided in
Part I. of the said Act, and all such applications shall be
made to the Commissioner of Crown Lands, Christchurch.
6. Each applicant shall state his or her residence, occupation, and condition in life (namely, whether married or single), and will be required to make the declaration prescribed in Schedules A, B, C to the said Act, according to the tenure under which the land is applied for.
7. Each applicant to purchase for cash shall undertake to pay immediately upon being declared the successful applicant of the price of the land; and the balance of the purchase-money, together with Crown-grant fee, must be paid within thirty days.
8. Each applicant for occupation with right of purchase or for lease in perpetuity shall undertake to pay immediately upon being declared the furchase or for lease in perpetuity shall undertake to pay immediately upon being declared the furchase or for lease in perpetuity shall undertake to pay immediately upon being declared the successful applicant for occupation with right of purchase or for lease in perpetuity shall undertake to pay immediately upon being declared the successful applicant the first half-year's rent, together with the lease- and registration-fee.

fee.

CHEDULE.
9. All rents must be paid half-yearly, in advance, on the 1st days of January and July in each year, as provided in section 157 of the said Act; and the first half-year's rent is payable as before provided.
10. Improvements and residence on the land comprised in each lease shall be as provided in Part III. of the said Act. The provisions of section 144, and all other provisions of the said Act with respect to substantial improvements, shall apply accordingly to lessees under these regulations. The provisions of section 141, and all other provisions of the said Act in respect of compulsory residence, shall apply accordingly to lessees under these regulations.
11. No lessee shall subdivide, sublet, or transfer the land held by him under these regulations, except under and subject to the provisions of Part I. of the said Act.
12. No person shall hold more than 1 acre. No married woman shall be eligible as a selector; but this provision shall not apply to any married woman who may become a transferee under a will or by virtue of an intesteoy.
13. All the provisions of the said Act, so far as applicable, shall extend and apply to the lands affected by these regulations, and to the applications and leases to be made and issued thereunder, and generally to the interests are thereby affected; and the mention of any particular provision of the said Act applicable to the particular case. case.

ALEX. WILLIS, Clerk of the Executive Council.

Terms	and	Conditions		Village - homestead outhland.	Allotments	in	
-------	-----	------------	--	----------------------------------	------------	----	--

RANFURLY, Governor. By his Deputy, ROBERT STOUT.

ORDER IN COUNCIL.

At the Government House, at Wellington, this thirteenth day of November, 1899.

Present: HIS EXCELLENCY THE GOVERNOR IN COUNCIL.

W HEREAS by the one-hundred-and-sixty-ninth section of "The Land Act, 1892," it is enacted that the Governor in Council may fix the terms and conditions upon which the lands in any village settlement shall be disposed of, subject as in the said section is provided: And whereas by a Proclamation made under the said Act on the tenth day of October one thousand eight hundred and ninetyby a Proclamation made under the said Act on the tenth day of October, one thousand eight hundred and ninety-nine, and published in the New Zealand Gazette on the nineteenth day of October, one thousand eight hundred and ninety-nine, the lands described in the First Schedule hereto have been set apart under the said Act and declared open for lease as village settlements, and it is expedient to fix the terms and conditions upon which the said lands shall be disposed of:

terms and conditions upon which the said lands shall be disposed of: Now, therefore, His Excellency the Governor of the Colony of New Zealand, in pursuance and exercise of the powers and authorities conferred by the said Act, and by and with the advice and consent of the Executive Council of the said colony, doth hereby fix the terms and conditions on which the lands mentioned in the First Schedule hereto shall be disposed of by way of lease in perpetuity, and which said terms and conditions are set forth in the Second Schedule hereto, and also doth direct that the lands shall be leased as village-homestead allotments only. village-homestead allotments only.

FIRST SCHEDULE.

SOUTHLAND LAND DISTRICT.

First-class Land.

			Lease in P Rent, 4 j	erpetuity : per Cent.
Section.	Block.	Area.	Rent per Acre.	Half-yearly Rent.

WALLACE COUNTY .- FLINT'S BUSH TOWNSHIP.

d. A. R. P. 4 0 0 8. 4 9.6 0 9 3, 4, 13, 14 | III. 1 7 Open land of fair quality; situation good; access good; no timber. Distant two miles from Thornbury Railwaystation. Burdened with £8, valuation for improvements.

4 9.6 0 9 7 5, 6, 11, 12 | III. 4 0 0 Open land of fair quality; situation good; access good; no timber. Distant about two miles from Thornbury Rail-way-station. Burdened with £11 7s. 6d., valuation for im-provements. Limit of holding in this village, one allotment.

SOUTHLAND COUNTY .- SEAWARD BUSH TOWNSHIP.

7 8	II. ″	0 0	ž	4 4	č.) 10) 10	
	about four						

from Seaward Bush Siding. Soil fair; bush light. Limit of holding in this village, ten acres. These sections are burdened with valuation for improvements as follows: Sec-tion 7, ± 8 , consisting of clearing ± 5 , fencing ± 3 ; Section 8, ± 12 , consisting of clearing ± 9 , fencing ± 3 .

SECOND SCHEDULE.

TERMS AND CONDITIONS OF LEASE.

1. THE lands enumerated above are first-class lands, and are divided into village-homestead allotments, open for selection on lease in perpetuity under the provisions of "The Land Act, 1892" (hereinafter referred to as "the

selection on lease in perpetuity under one provisions of "The Land Act, 1892" (hereinafter referred to as "the said Act").
2. The day on which the land shall be open for selection shall be Friday, the 19th day of January, 1900.
3. The rentals stated shall be the prices at which the land shall be open for selection.
4. Applications for leases shall be made in manner as provided in Part I. of the said Act; and all such applications shall be made to the Commissioner of Crown Lands, Invercargill; and leases will be issued in accordance with the provisions of Part I. aforesaid.
5. Each applicant shall state his or her residence, occupation, and condition in life (namely, whether married or single), and will be required to make the declaration prescribed in Schedule C of the said Act.
6. Each applicant shall pay the first half-year's rent, together with the lease- and registration-fee, and the valuation for improvements, immediately the application has been approved or declared successful at the ballot.
7. All rents must be paid half-yearly in advance, on the 1st days of January and July in each year, as provided in section 157 of the said Act; and the first half-year's rent is payable as before provided.

section 157 of the said Act; and the first half-year's rent is payable as before provided. 8. No lessee shall hold more than the maximum area stated above, including that already held, and such area shall be held for his or her sole use and benefit, and not for the use or benefit of any other person whomsoever. No married woman shall be eligible as a selector; but this provision shall not apply to any married woman who may become a transferee under a will or by virtue of an intestacy. intestacy.

intestacy.
9. Improvements and residence on the land comprised in each lease shall be as provided in Part III. of the said Act. The provisions of section 144, and all other provisions of the said Act with respect to substantial improvements, shall apply accordingly to lessees under these regulations. The provisions of section 141, and all other provisions of the said Act in respect of compulsory residence, shall apply accordingly to lessees under these regulations.
10. No lessee shall subdivide, sublet, or transfer the land held by him under these regulations, except under and subject to the provisions of Part I. of the said Act.
11. All the provisions of the said Act, so far as applicable, shall extend and apply to the lands affected by these regula.

11. All the provisions of the said Act, so far as applicable, shall extend and apply to the lands affected by these regula-tions, and to the applications and leases to be made and issued thercunder, and generally to the interests created, and the persons whose rights, liabilities, or interests are thereby affected; and the mention of any particular provision of the said Act shall not be deemed to exclude any other provision of the said Act applicable to the particular case. ALEX. WILLIS

ALEX. WILLIS Clerk of the Executive Council

Notice of Election of a Member of the Board of Conciliation for the Wellington Industrial District.

RANFURLY, Governor. By his Deputy ROBERT STOUT.

IN pursuance and exercise of the powers and authorities conferred upon me by "The Industrial Conciliation and Arbitration Act, 1894," I, Uchter John Mark, Earl of Ranfurly, the Governor of the Colony of New Zealand, do hereby notify that

JAMES RUSSELL, of Wellington, Builder,

has been duly elected a member of the Board of Conciliation for the Wellington Industrial District, vice Henry Field, resigned.

As witness the hand of His Excellency the Governor, this fifteenth day of November, one thousand eight hundred and ninety-nine.

R. J. SEDDON.

Honorary Vice-Consul for Spain at Wellington appointed.

Colonial Secretary's Office, Wellington, 8th November, 1899. IS Excellency the Governor, by his Deputy, directs it to be notified that he has been instructed by Her Majesty's Principal Secretary of State for the Colonies to propulse the amount of recognise the appointment of

ALEXANDER H. TURNBULL, Esq.,

as Honorary Vice-Consul for Spain at Wellington. J. CARROLL. Returning Officer, Northern Maori Electoral District, appointed.

Colonial Secretary's Office. Wellington, 8th November, 1899.

weilington, 8th November, 1899. H IS Excellency the Governor, by his Deputy, has been pleased to appoint pleased to appoint

JOHN BERNARD WILLIAMS

to be Returning Officer, under "The Electoral Act, 1893," for the Northern Maori Electoral District, vice James S. Clendon, retired. J. CARROLL.

Public Vaccinator, Featherston District, appointed.

Colonial Secretary's Office, Wellington, 11th November, 1899. H IS Excellency the Governor, by his Deputy, has been pleased to appoint RTHUR EDWARD ALBERT PALMER, Esq., M.B. and Ch. B., Univ. N.Z., ARTHUR EDWARD

to be a Public Vaccinator, under "The Public Health Act, 1876," for the District of Featherston.

J. CARROLL.

Officers under "The Fisheries Conservation Act, 1884," Otago District, appointed.

Colonial Secretary's Office, Wellington, 14th November, 1899.

T is hereby notified that, in pursuance and exercise of the power and authority conferred by section 9 of "The Fisheries Conservation Act, 1884,"

NEPTTUNE THOMAS JOPSON, of Rough Ridge, Wedderburn, and

DONALD CAMERON, of Clinton,

have been appointed officers for the purposes of that Act within the Otago Acclimatisation District. W. C. WALKER.

Deputy Registrar of Marriages, &c., appointed.

Colonial Secretary's Office, Wellington, 15th November, 1899. H IS Excellency the Governor, by his Deputy, has been pleased to appoint

ALFRED WESTON KIRTON

to be the Deputy of the Registrar of Marriages and of Births and Deaths for the District of Huntly. W. C. WALKER.

Rangers under the Animals Protection Acts, Otago District, appointed.

Colonial Secretary's Office, Wellington, 15th November, 1899. H IS Excellency the Governor, by his Deputy, has been pleased to appoint pleased to appoint

NEPTTUNE THOMAS JOPSON and DONALD CAMERON

to be Rangers, under "The Animals Protection Act, 1880," and the Acts amending the same, for the District of Otago. W. C. WALKER.

Inspector of Stock, &c., appointed .-- Notice No. 578.

Department of Agriculture (Live stock Branch), Wellington, 15th November, 1899. HIS Excellency the Governor, by his Deputy, has been pleased to appoint (temporarily)

ROBERT ROWAN

to be an Inspector of Stock, in terms of "The Stock Act, 1893," and an Inspector under and for the purposes of "The Rabbit Nuisance Act, 1882," and its amendments. To date from the 1st day of November, 1899. T. THOMPSON, For Acting Minister for Agriculture.

Inspector of Stock, &c., appointed.-Notice No. 579.

Department of Agriculture (Live-stock Branch),

Wellington, 15th November, 1899. IS Excellency the Governor, by his Deputy, has been pleased to appoint (temporarily)

JOHN KERR

to be an Inspector of Stock, in terms of "The Stock Act, 1893," and an Inspector of Stock, in terms of "The Stock Act, 1893," and an Inspector under and for the purposes of "The Rabbit Nuisance Act, 1882," and its amendments. To date from the 1st day of November, 1899. T. THOMPSON, For Acting Minister for Agriculture.

Inspector of Sea-fishing appointed.

Marine Department, Wellington, 15th November, 1899. If IS Excellency the Governor, by his Deputy, has been pleased, in pursuance of the power and authority vested in him by subsection (2) of section 6 of "The Sea-fisheries Act, 1894," to appoint

LAKE FALCONER AYSON

to be an Inspector of Sea-fishing under the above-mentioned Act, as from the 6th instant.

WM. HALL-JONES.

Inspector of Factories appointed.

Department of Labour.

Wellington, 13th November, 1899. IS Excellency the Governor, by his Deputy, has been pleased to appoint the under-mentioned person to be an Inspector under "The Factories Act, 1894," and to assign to him the district set opposite his name, viz. :--

 Name.
 District.

 Constable Richard WILLIAM
 The Middle Island of the Co-lony of New Zealand, and the islands adjacent thereto.

T. THOMPSON,

For Minister of Labour

Services of Volunteer Bearer Corps accepted.

Defence Office, Wellington, 10th November, 1899. I IS Excellency the Governor, by his Deputy, has been pleased to accept, under clause 39, (1), "The Defence Act, 1886," the services of the Wellington Wellington

Acceptance to date from the 6th day of November, 1899.

T. THOMPSON.

Volunteer Officer resigned.

Defence Office

Wellington, 10th November, 1899. H IS Excellency the Governor, by his Deputy, has been pleased to scient the resignation of the held by the under-mentioned officer:-

New Zealand Volunteer Medical Staff.

Surgeon-Captain George Wilson. Date of resignation, 20th September, 1899.

T. THOMPSON

Special Order, made by the Cook County Council, amending Boundaries of Ngatapa and Waikohu Road Districts.

Colonial Secretary's Office

Wellington, 13th November, 1899. THE following special order, made by the Cook County Council, is published in accordance with the provisions of "The Counties Act, 1886."

W. C. WALKER.

COOK COUNTY.

COOK COUNTY. Cook County Council Office, Gisborne, 1st November, 1899. A SPECIAL order made by the Cook County Council on Friday, 28th July, 1899, and confirmed at a subsequent meeting held on Wednesday, 1st November, 1899:---Resolved, That, in accordance with the prayer of a petition of a majority of the ratepayers in a part of the Ngatapa Road District (as defined in *Gazette* No. 98, 15th December, 1892, page 1665), the boundaries of the Waikohu and Ngatapa Road Districts be amended, and that the boundaries of those districts be as defined in the Schedule hereto. This special order to come into force upon the gazetting

This special order to come into force upon the gazetting thereof.

The common seal of the Chairman, Councillors, and In-habitants of the County of Cook was hereto affixed in the presence of JOHN WARREN,

Clerk, Cook County Council.

I certify that the foregoing special order has been made in accordance with the law, and that all the provisions of "The Road Boards Act, 1882," have been complied with. JOHN WARREN, Clerk, Cook County Council. Dated this 1st day of November, 1899.

Amended Boundaries of Ngatapa Road District. Commencing at the junction of the Waikohu Stream and the Waipaoa River; thence easterly and northerly by the centre of the said river to the centre of the old Gisborne-

Whatatutu Road; thence easterly along centre of that road to the western boundary of Ruangarehu Block; thence northerly along that boundary produced to the centre of the Waipaoa River; thence easterly and southerly by the centre of that river to the Waikaahu Stream: thence in a westerly direction by the Waikaahu, Waikaka-riki, and Mangatoitoi Streams to the north-eastern corner of the Okahuatiu No. 2 Block: thence by the southern boundary of the Okahuatiu Streams to the north-eastern corner of the Okahuatiu No. 2 Block; thence by the southern boundary of the Okahuatiu No. 1 and the Wharekopae No. 1a Block to the south-western corner of the Wharekopae No. 18⁸ Block; thence by the south-western boundaries of the last-mentioned block, Run No. 47, and Waik hu-Matawai Block to the Koranga Stream; thence by the Koranga Stream to the western corner of the Motu Block; thence by the north-western and north-eastern boundaries of the said Motu Block to the Bangiriri Stream; thence by the said Rangiriri Stream and Waikohu Stream to the junction of the latter with the Wai-paoa River, the point of commencement.

mended Boundaries of the Waikohu Road District.

Amended Boundaries of the Warkona Roda District. Commencing at the junction of the Mangatu River with the Waipaoa River; thence westerly and northerly, follow-ing the first-mentioned river to its source; thence by a straight line to Trig. Station 139, Taumata-a te Kobakoha; thence south-westerly by the Whakatane County boundary to the Motu River; thence southerly by that river to the Kaitawea Stream, being the north-eastern corner of Sec-tion 12, Block III., Motu Survey District; thence in a southerly direction by the eastern boundaries of that section and Section 1 of Block IV. (Grown lands), and Section 2 of Block VIII. (Education Reserve), Section 1 of Block VIII. to the Rangiriri Stream; thence southerly by that stream to its junction with the Waikohu River; thence generally south-easterly by the Waikohu River to its junction with the Waipaoa River; thence easterly and northerly by the centre of that river to the centre of the old Gisborne-Whatatuu Road; thence easterly along centre of that road to the western boundary of Ruangarehu Block; thence northerly along that boundary produced to the centre of the Waipaoa River; thence easterly and southerly by the entre of that river to the north-western corner of Section 65, Block IX., Waimata Survey District; thence south-easterly by the north-eastern boundaries of that section and Sec-tions 76, 58, 77, and 81 of Block IX., 66, 67 of Block VIII., 69, 74 of Block X., to the Waihirere Block; thence north-easterly by the north-western boundaries of that block to the western most corner of the Kopuatuaki Block ; thence north-easterly by the north-western boundaries of that block to the western corner of Waimata West A Block and Waimata West No. 1 Block ; thence northerly by the southern boundary of that section 16, Block VII., Waimata Survey District; thence north-westerly by the southern boundary of that section to the Mangataikehu Stream; thence following that stream in a north-westerly direction to the westernmost corner of Section 15A, Block II., Wai-mata Su Commencing at the junction of the Mangatu River with the Waipaoa River; thence westerly and northerly, followthence following that stream in a north-westerly direction to the westernmost corner of Section 15A, Block II., Wai-mata Survey District; thence generally north-easterly by the north-western boundaries of that section. Section 15, and the northern boundary of Run No. 60, to the southern-most corner of Run 44; thence north-westerly and northern boundaries of that run to the western, western, and northern boundaries of that run to the western boundary of Run 58; thence northerly along that boundary to the north-western corner of said Run 58; thence northerly by a straight line to Trig. Station 134, Arakihi; thence north-easterly by a straight line to Trig. Station 168; thence northerly by a straight line to Trig. Station 176, Tangihanga; thence westerly by a straight line produced towards Trig. Station 178, stopping at its intersection with the north-western boundary of the Tutamoe Block; thence south-westerly and south-easterly by the easterly and north-eastern boundaries of the Waipaca No. 2 Block to the Waingaromia River; thence south-westerly by that river to its junction with the Wai-tangi Stream; thence north westerly and south-westerly by that stream to its intersection with the northern boundary of the Pakake-a-Whirikoka No. 4 Block; thence westerly and southerly along that boundary to the Mangataikapua Stream; thence south-westerly by that river to its junction with the Mangatu River, the point of com-mencement. mencement.

Special Order made by the Moa Road Board, County of Taranaki.

Colonial Secretary's Office, Wellington, 18th November, 1899. HE following special order, made by the Taranaki Road Board, is published in accordance with the provisions "The Road Boards Act, 1882."

W. C. WALKER.

MOA ROAD BOARD. Special Order.

THAT, to secure the repayment of a loan of £1,500, raised under "The Government Loans to Local Bodies Act, 1886," That, to sective the repayment of a total of 2,500, task? in the Government Loans to Local Bodies Act, 1886, for the purpose of forming and metalling the Kaimata Road North, Bristol Road East, Rimutauteka Road, and portion of Mangaone Road from Section 3, Block II., Huiroa S.D., upwards, a special rate of $\frac{14}{16}$ d. in the pound be made and levied over the following lands, which are hereby constituted the "Kaimata North, Bristol East, Rimutauteka, and por-tion of the Mangaone Roads Special Rating District": Sections 9, 18, 19, 20, and the eastern portion of 28, Block I., Huiroa S.D.; Sections 3, 4, 5, 6, and the western portion of 7, Block II., Huiroa S.D.; Sections 1, 2, 3, 4, 5, 6, 7 (in two subdivisions), 8, 9, 10, 11. Block XIV., Waitara S.D.; Sections 1, 2, 3, 4, 5, 6, 7, 8, 10, 11, 12, Rimutauteka. Such rate to be an annual-recurring rate for twenty-six years, and to be payable in two half-yearly instalments, on the 1st day of January and the 1st day of July in each year. J. BROWN, Chairman.

Chairman.

I hereby certify that the above special order has been made by the Moa Road Board in accordance with the provisions of "The Road Boards Act, 1882." A. E. ATKINSON

Clerk.

Result of Poll for Proposed Loan, Bruce County.

Colonial Secretary's Office, Wellington, 14th November, 1899. THE following notice, received from the Chairman of the Bruce County Council, is published in accordance with the provisions of "The Local Bodies' Loans Act, 1886." W. C. WALKER.

COUNTY OF BRUCE. RESULT of poll taken on the 27th day of October, 1899, upon the proposal to borrow £1,500 under "The Government Loans to Local Bodies Act, 1886," and its amendments, for the metalling of certain roads in the Tokomairiro Rid-

roll, 304: Number of ratepayers voting in favour of the proposal, 78; number of votes recorded in favour of the proposal, 108; number of votes recorded in favour of the proposal, 108; number of votes against the proposal, 8; votes not recorded, 188. As a majority of the ratepayers did not vote in favour of the proposal, I hereby declare the proposal lost. ROBERT MURRAY,

Chairman.

Milton, 2nd November, 1899.

Letters of Naturalisation issued.

Colonial Secretary's Office.

Wellington, 15th November, 1899. IS Excellency the Governor, by his Deputy, has been pleased to issue Letters of Naturalisation, under "The Aliens Act, 1880," in favour of the under-mentioned persons :-

Name.	Occupation.	Residence.
Adéle Bader	Canvasser	Wellington.
Henriette Augusta Bay		Kaiwarawara.
Johan Georg Bay		Kaiwarawara.
August Brown	Labourer	Mauriceville.
	Farmer	Ashhurst.
Karl Engel	Labourer	Maheno.
George Golay	Farmer	Lakeside.
Christopher Gullicksen	Sailor	Waihopo.
Henry Johnsen	Fisherman	Moeraki, Otago.
Ferdinand Koberstein	Settler .	West Waitapu.
Rasmus Madsen	Carpenter	Dunedin.
Olof Olson	Settler	Parkville.
Lars Persson	T 1/	Palmerston N.
Max Ramm	a	Waihopo.
Christine Simonsen	T 11 T 11	Canvastown.
Rasmus Simonsen		Canvastown.
Carl Wilhelm Tritt		East Oxford.
	W.	C. WALKER.

Tenders.

Public Works Department

Wellington, 14th November, 1899. HE following list of successful and unsuccessful tenders for the Boiler-house, Drying-closet, and Chimney

Contract, at the Mount View Asylum, Wellington, is published for general information. WM. HALL-JONES,

Minister	for	Public	Works.

ļ	the last reaction	
į	Accepted.	£ s. d.
Ì	John Moffat, Wellington	$552 \ 11 \ 1$
	Declined.	
	Priddy and Muir, Wellington	617 0 0
	James Russell, Wellington	687 0 0
	James Bruce, Wellington	760 0 0

Tenders.

Public Works Department, Wellington, 14th November, 1899.

Weington, 14th November, 1899. THE following list of successful and unsuccessful tenders for the Boilers and Drying-closet Fittings Contract, at the Mount View Asylum, Wellington, is published for general information.

WM. HALL-JONES, Minister for Public Works.

Accepted. £ s. d. S. Luke and Co. (Limited), Wellington 945 0 0 Declined. 968 10 0 6

1,018 14

Notice to Mariners, No. 44 of 1899.

Marine Department, Wellington, 7th November, 1899.

THE following Notices to Mariners, received from the Hydrographer to the United States Navy, Washing-ton, D.C., are published for general information. WM. HALL-JONES.

(903.) SOUTH PACIFIC OCEAN. - REPORTED REEF IN LATITUDE 32° 18' S., Longitude 151° 8' W.

32° 18' S., LONGTTUDE 151° 8' W. CAPTAIN H. N. LAMBERT, of the ship "Wachusett," reports that on 4th June, 1899, about 9 hours a.m., the ship passed over a reef, which appeared to be of coral formation, in latitude 32° 18' S., longitude 151° 8' W. The reef appeared to be about 500 ft. wide, and the depth of water on it was estimated to be 5 to 6 fathoms. No soundings were taken. The bottom showed dark grey with deep blue on both sides of the reef. The weather was clear and sea smooth.

(893.) ENGLAND.-SOUTH COAST.-BEACHY HEAD.-NEW LIGHT-HOUSE AND TEMPORARY ADDITIONAL LIGHT.

The Trinity House, London, has given notice that, on or about 20th August, 1899, a fixed red light will be exhibited from a staging on the foreshore about 2,200 yards S. 76° E. true (S.E. by E. § E. mag.) from Beachy Head Lighthouse,

on which spot a new lighthouse is being erected.
Approx. position: Lat. 50° 44' N., long. 14' 40" E.
British Admiralty charts: Nos. 1, 1598, 2675c, 2451, and
1652. Admiralty List of Lights, Part i., 1899, No. 158a,
page 34. Channel Pilot, Part i., 1893, page 318. By order of the Bureau of Equipment.

J. E. CRAIG, Captain, U.S.N., Hydrographer.

Subsidies to Public Libraries.

Education Department, Wellington, 30th October, 1899. Deen voted by Parliament for distribution to public libraries

The distribution will take place on the 8th February, 1900, and no claim will be entitled to consideration that shall not have been sent in in due form and received by the Secretary for Education, Wellington, on or before the 31st January, 1900.

January, 1900. A library to be entitled to a subsidy must be public in the sense of belonging to the public, and of not being under the control of an association, society, or club, whose member-ship is composed of a section of the community only, and if within a borough it must be open to the public free of charge. The receipts for the year must not have been less than £2, exclusive of moneys received from endowments, or from Government, or from Borough or County Councils, or of or special building purposes, or as rent, hire, or considera-tion for the use of any room, or building, or land belonging to the institution, in respect of none of which will subsidy be allowed. The *net* proceeds of concerts, lectures, or other be allowed. The *net* proceeds of concerts, lectures, or other entertainments on behalf of the current expenses of the

library will be regarded as voluntary contributions. A sub-sidy will not be given to more than one library in the same A subtown

In the division of the vote, a nominal addition of $\pounds 25$ will be made to the amount of the income of each library derived from subscriptions, donations, and rates, and the vote will be divided according to the amounts thus augmented; but no library will receive credit for a larger income than $\pounds75$ — that is, in no case will the augmented amount on which distribution is based exceed £100. The whole of the subsidy must be expended in the pur-

The whole of the subsidy must be expended in the pur-chase of books for the library. Application to share in the distribution must be by means of a statutory declaration by the Chairman, or Secretary, or Treasurer of the institution on behalf of which it is made, and must be accompanied by a statement of the receipts and expenditure of the institution for the year ending on the 31st day of December, 1899; and such declaration must be on the form provided for the purpose, which form shall be as follows:--follows:

DECLARATION.

DECLARATION. I, [Name], of [Place of abode], [Occupation], do solemnly and sincerely declare that I am Chairman [or Secretary, or Treasurer] of the [Name of institution]; that during the year ending on the 31st day of December, 1899, the receipts of the aforesaid institution for the maintenance of the library only were as follows: From rates levied by a local governing body under "The Public Libraries Act, 1869," pounds shillings and pence; from the subscriptions of members, pounds shillings and pence; and from voluntary contributions other than mem-bers' subscriptions, pounds shillings and pence. And I do solemnly and sincerely declare that the information hereinafter furnished by me in the appendix hereto is correct in every particular; that the abstract of accounts is a true statement of the receipts and expenditure of the institution for the year ending on the expenditure of the institution for the year ending on the Jist day of December, 1899; and that by the rules of the institution admission to the reading-room is open to the public

free of charge. And I make this solemn declaration conscientiously General Assembly of New Zealand intituded "The Justices of the Peace Act, 1882." (Signature.)

Declared at

, this day of January, 1900, , Justice of the Peace [or Solicitor, or before me-Notary Public].

[Here affix and cancel a stamp at 2s. 6d.]

[Here affix and cancel a stamp at 2s. 6d.] [Nore.—The words relating to free admission may be struck out if the library is not in a borough. The words in brackets are not part of the form, but indicate matter to be inserted or substituted.] Copies of the form of application may be obtained from the Secretary for Education, Wellington, and from the Secretary of any Education Board.

W. C. WALKER.

Bonus for the Production of Quicksilver.

Mines Office. Wellington. 17th February, 1898. OTICE is hereby given that a bonus of fourpence (4d.) per pound will be paid on the production of the first one hundred thousand pounds weight (100,000lb.) of good marketable retorted quicksilver, free from all impuri-ties, from any mine in New Zealand, on the following con-ditions that is to say -

ditions, that is to say:--1. That at least one-third of the quantity is produced on or before the 31st March, 1900. and the remaining two-thirds on or before the 31st March, 1901.

2. No bonus will be payable until the whole of the one hundred thousand pounds (100,000 lb.) of quicksilver has been produced as stipulated to the satisfaction of an officer to be appointed by the Minister of Mines, and on whose certificate alone the bonus will be paid.

certificate alone the bonus will be paid. 3. In the event of more than one person producing the required quantities of quicksilver before the dates named, inquiry will be made by the officer above referred to, when, if it is found that each applicant is equally entitled to a bonus, the amount will be divided in proportion to the quantities produced by each applicant, but in no case shall any bonus be paid until at least one hundred thousand pounds (100,000 lb.) of quicksilver has been produced in the aggregate. aggregate.

A. J. CADMAN, Minister of Mines.

Bonus on Mineral Oil produced from Shale obtained in New Zealand.

Colonial Secretary's Office. Wéllington, 29th October, 1898. OTICE is hereby given that a bonus will be paid for the production of mineral oil under the following conditions:

1. A bonus of 1s. per gallon (£5,000) will be paid on the first 100,000 gallons of mineral oil produced from shale obtained in the Colony of New Zealand, the oil to be of a quality approved of by Government, and to be sold at a rice not exceeding 1s. a gallon at any port of shipment in the colony.

2. Notice of intention to claim the aforesaid bonus must be given in writing to the Colonial Secretary not later than the 31st December, 1899.

The claim must be made before the 30th June, 1900.
 The first claimant who proves to the satisfaction of the Government that he has fulfilled all the conditions to be the recipient of the bonus.

5. The other conditions—as to quantity, priority, quality, and value—to be fulfilled to the satisfaction of an officer appointed for the purpose by the Government.

J. CARROLL.

Bonuses for Encouragement of New Zealand Hemp (Phor-mium tenax) Industry. - Notice No. 535.

Department of Agriculture, Wellington, 18th February, 1899.

BONUS No. 1.

BONUS of £1,750 is offered for a machine or process for dressing New Zealand hemp (*Phormium tenax*) which shall be an improvement on the machines or processes now in use, and which shall, after trial, be found to materially reduce the cost of production, improve the product, or increase the quantity of dressed fibre. The following are the conditions :--

1. All applications for the bonus must be sent addressed to the Hon. the Minister for Agriculture, Wellington, and must reach him not later than the 31st March, 1900. Each application must be accompanied by a description of the machine or process, particularly stating improvements on present machines or processes, and also the cost at which the machine or process can be supplied.

the machine or process can be supplied. 2. The applicants must be prepared to submit their machines or processes to examination at such time and place as the Government may direct. 3. The Government shall appoint a committee of three or more experts, to whom all applications shall be submitted. Such committee shall, after perusal, state what machines or processes they deem worthy of consideration, and may in-spect the same at any place within the colony; and, having so inspected the whole or any of them, may direct that the whole or any of them be brought for further trial to such place as they may think fit. The cost of bringing the machines or appliances on to the

place as they may think fit. The cost of bringing the machines or appliances on to the ground, from within the colony, supplying the necessary shafting, motive power, and buildings, to be defrayed by the Government. If any machine sent from beyond the colony is awarded the bonus or part thereof, then the cost of bring-ing such machine shall be borne by the Government. The following shall be the basis of the test:----The committee shall supply a sufficient and equal quan-

The committee shall supply a sufficient and equal quan-tity of green hemp to each machine or process as a test. The committee shall take into consideration— The time occupied by each machine or process in the

operation; The cost of labour and time required after the fibre has left the machine or process before it is ready for baling:

The percentage of dressed fibre and tow produced by

The percentage of dressed nore and tow produced by each machine or process;
The cost of producing the same;
The cost of the machine, and the simplicity and durability of the working parts.
On completion of the tests the committee shall furnish a report to the Minister on all the machines or processes which they have examined or tested, and shall state,—

(1.) The machine or process which they consider on the whole the most efficient and economic.
(2.) Whether they consider that any machine or process

- - (2.) Whether they consider that any machine or process tested so materially reduces the cost of production, or improves the product, as to be worthy of the whole bonus or of a part only.
 (3.) Whether, in the event of no one machine or process they doem any
- being entitled to the whole bonus, they deem any machine or process worthy of a part of the bonus, and, if so, how much.

Bonus No. 2.

A bonus of £250 is offered for a process of utilising the waste products of the hemp. The first three conditions of Bonus No. 1 to apply to this

also. The committee shall supply a sufficient and equal quan-

The committee shall supply a sum of the task of the quartum of the waste products to each process as a test. On completion of the tests the committee shall report to the Minister, and shall give the following particulars of each process: (a.) The nature of the article made. (b.) The

quantity produced, and the cost of production. (c.) The value of the product. (d.) Whether any of the processes are of sufficient importance to warrant the Minister in giving (1) the whole, or (2) any part, of the bonus; (3) if a part only, how much. JOHN McKENZIE, Weinigton, 14th November, 1899. Minister for Agriculture.

Examination for Mine-managers' and Battery-superintendents Certificates.

Mines Department, Wellington, 2nd October, 1899. A N examination of candidates for certificates as First-intendents under "The Mining Act, 1898," and First- and Second-class Mine-managers under "The Coal-mines Act, 1891," will be held on Tuesday, the 30th January, 1900, and three following days, at places to be hereafter named. All applications, with necessary certificates, and fee of £1, must be addressed to "The Secretary of the Board of Examiners under the Mining Act or Coal-mines Act, Wellington," and must be received before the 30th December, or they will not be dealt with until the following examination. Forms of application may be obtained at Schools of Mines, Thames, Waihi, and Coromandel, also from Inspector of Mines, Westport and Dunedin. Westport and Dunedin.

T. H. HAMER, Secretary to the Board of Examiners.

Notice of the Laying-off of Roads over Native Lands in the Mangatoro Survey District.

NOTICE is hereby given, under the authority contained in section 72 of "The Native Land Court Act, 1894," and the amendments thereof, that the roads mentioned in the Schedule hereto were, on the 11th June, 1898, surveyed and laid off over the Native lands therein mentioned, under my direction; and that, in terms of the said Act, the site of such roads shall be deemed to be roads dedicated to the public, and shall vest in Her Majesty.

SCHEDULE.

Ar	pro nat eas and ke	e of ls	Being Part of Native Block	Block.	Survey District.	Shown on Plan marked	Coloured on Plan
л. 13	в. 1		Ngapaeruru	11.	Mangatoro	874	Red.
2	1	25	Īb No. 2 Pukokomuka	v.		875	,
			or Kopu- kokomiko				

As the said areas are delineated upon the plans marked as above mentioned, deposited in the District Office of the Lands and Survey Department, Napier, in the Hawke's Bay Land District, and thereon coloured as above stated.

Dated this 11th day of November, 1899.

S. PERCY SMITH, Surveyor General.

Notice by the Public Trustee under "The Unclaimed Lands Act, 1894."

To the owner or owners of a parcel of land, containing 5 acres 1 rood, more or less, being Suburban Section 1004, District of Arahura, in the Provincial District of West-land, subject to certain exceptions or rights as appears on the face of the title to the said land. The last registered owner is Thomas Morgan, described as of Ho Ho Creek, Westland, gardener, who cannot be traced. The land is partly occupied by Mr. D. Cullen, of Three-Mile, near Hokitika, hotelkeeper, and partly by a Mr. Keogan.

WHEREAS the Public Trustee has instituted inquiries, and has not thereby ascertained who the owner or owners of the above-described land is or are, and believes that such owner is, or owners are, not in the colony : Now, this notice calls upon such owner or owners, within six months of the date of the publication of this notice in this *Gazette*, to establish to the satisfaction of the Public Trustee

his or their title to the land specified in this notice; and, if such owner does or owners do not, within the time limited, so establish his or their title, the Public Trustee will exercise the powers and authorities granted to him in and by "The Unclaimed Lands Act, 1894."

Dated this 13th day of November, 1899. J. J. M. HAMILTON,

в

Deputy Public Trustee.

Wellington, 14th November, 1899. NOTICE is hereby given that, no person having taken out administration, the Public Trustee has filed in the Office of the Supreme Court at Wellington an election to administer the several intestate estates of the persons to administer the several intestate estates of the persons deceased whose names, residences, and occupations, so far as known, are hereunder respectively set forth, their gross pro-perties being estimated not to exceed £250 in each case. Donald Gunn, late of Rae's Junction, in the Provincial District of Otago, farmer. Filed on the 2nd day of Novem-ber, 1899. Henry Carter, late of Auckland, in the Provincial Dis-trict of Auckland, marble-polisher. Filed on the 3rd day of November, 1899.

November, 1899.

Thomas Mansell, late of Westport, in the Provincial District of Nelson, carter. Filed on the 11th day of

November, 1899. Thomas Auld, late of Caversham, in the Provincial Dis-trict of Otago, tailor. Filed on the 13th day of November, 1899

John Gardiner, late of Taihape, in the Provincial District of Wellington, labourer. Filed on the 13th day of November. 1899.

Frederick Boyce, late of Cheviot, in the Provincial Dis-trict of Canterbury, bricklayer. Filed on the 13th day of November, 1899.

J. J. M. HAMILTON, Deputy Public Trustee.

Officiating Ministers for 1899.-Notice No. 33.

Registrar-General's Office, Wellington, 13th November, 1899. PURSUANT to the provisions of an Act of the General Assembly of New Zealand passed in the forty-fourth year of the reign of Her Majesty Queen Victoria, and in-tituled "The Marriage Act, 1880," the following name of an Officiating Minister within the meaning of the said Act is published for general information :-

The Neu	ton Gospel Mission.
The Rever	end Richard Wilson.
	E. J. VON DADELSZEN,
	Registrar-General.

Notice under "The Victoria College Act, 1897," and the Regulations made by Virtue thereof.

L HEREBY notify that, a vacancy having occurred on the Victoria College Council by the resignation of the Very Reverend Dr. Watters, one of the parliamentary representa-tives, an election by the parliamentary electors has been held, and

Mr. CHARLES PRENDERGAST KNIGHT, LL.D., of Wellington, has been duly elected to fill such vacancy.

CHAS. P. POWLES, Returning Officer.

Wellington, 13th November, 1899.

Commissioner of the Supreme Court appointed.

TOTICE.—CHARLES FREDERICK KENNEDY, of 110, Cannon Street, London, England, Street, Jondon, England, Street, Jondon, England, Street, Jondon, Street, S NOTICE.—CHARLES FREDERICK KENNEDY, of 110, Cannon Street, London, England, a Solicitor of the Supreme Court of Judicature in England, has this day been appointed by his Honour Joshua Strange Williams, Esq., a Judge of the Supreme Court of New Zealand, under the 2nd section of "The Commissioners of the Supreme Court Act, 1875," to be a Commissioner of the Supreme Court of New Zealand in England for the purpose of administering and taking all such oaths, affidavits, and affirmations as in the said section mentioned. mentioned

Dated at Dunedin, this 3rd day of November, 1899. COLIN McK. GORDON,

Registrar.

Civil Service Senior Examination.

Education Department, Wellington, 20th July, 1899. I N pursuance of regulations under "The Civil Service Reform Act, 1886," notice is hereby given that for the Senior Examination of January, 1901, the period of litera-ture will be from 1800 to 1850, and the special books will be Carlyle's "Sartor Resartus" and Milton's "Samson Agonistes."

W. C. WALKER, Minister of Education.

Crown Lands Notices.

Lands open for Sale or Selection in the Hawke's Bay Land District.

Lands and Survey Office, Napier, 13th November, 1899. THE under-mentioned lands will be open for selection at the Lands and Survey Office, Napier, on Friday, 5th January, 1900.

If more than one application be received for the same section on the same day, then the order of selection shall be decided by ballot on the following day, at 10 a.m., at the District Lands and Survey Office, Napier.

SCHEDULE.

HAWKE'S BAY LAND DISTRICT.

Village Allotments, opened under the Optional System.

ion.			7 E B	Cas per) ISTI		0 87	.R.P	n.	I By	5.P. ster	n.
	1					BICT.						
	1	_										
29*	1	в. 0	Р. 0	£	s. 0	đ. 0	£ 0	в. 5	d. 0	£ 0	s. 4	đ. 0
	٦	Wн	İBTU	KUR.	• V:	ILLAC	E.					
39 45	0	${f 2}{2}$	5 27	7 10	10 0	0 0	0 0	7 10	6 0	0 0	6 8	0 0
		39 0 45 0	39 0 2 45 0 2	39 0 2 5 45 0 2 27	$\begin{array}{c ccccccccccccccccccccccccccccccccccc$	39 0 2 5 7 10 45 0 2 27 10 0	39 0 2 5 7 10 0 45 0 2 27 10 0 0		39 0 2 5 7 10 0 7 45 0 2 27 10 0 0 10		39 0 2 5 7 10 0 7 6 0 45 0 2 27 10 0 0 10 0 0	39 0 2 5 7 10 0 7 6 0 6 45 0 2 27 10 0 0 10 0 0 8

On Section 29, Block V., Weber Survey District, there is a

small hut, erected two years ago, while the land is laid down in grass, and the section is ring-fenced. The two Whetukura Village sections have both been occu-pied, but no improvements have been effected of any value.

ERIC C. GOLD SMITH, Commissioner of Crown Lands.

Small Grazing-runs, Wellington Land District, open for Application.

District Lands and Survey Office, Wellington, 7th November, 1899. OTICE is hereby given that the under-mentioned small grazing-runs will be open for lease on application, in terms of section 39 of "The Victoria College Act, 1897," at the District Lands and Survey Office, Wellington, on and after Wednesday, the 10th January, 1900, at the half-yearly rentals noted below. In case of more than one application for the same run on the same day, priority of selection will be decided by ballot on the following day, at 11 a.m.

SCHEDULE.

Wellington Land District. — Patea County. — Nukumaru Survey District.

Second-class Pastoral Country.

Section.	Block.	Area.	Rent per Acre.	Half-yearly Rent.
1 1в	I. I., V.	A. R. P. 2,200 0 0 1,780 0 0	s. d. 1 0 1 0	£ s. d. 55 0 0 44 10 0

This land is situated on the Waitotara River. Section 1 contains 2,200 acres, and Section 1B 1,780 acres, consisting of good birch ridges but very narrow valleys. The timber is tawa, rata, rimu, &c., with the usual undergrowth, and the land will make good sheep-country, estimated to carry two sheep to the acre. On Section 1 there is a good homestead-site north of the road dividing the lots, where there is a clearing of from 5 to 7 acres. On Section 1B there are two good flats on the Waitotara River, estimated to contain 15 to 20 acres each, one of which has from 8 to 10 acres cleared immediately. There is a dray-road already made for seven miles from Waitotara River, dividing the two blocks. The nearest part of the reserve is about ten miles from Wai-totara by the formed road. This land is situated on the Waitotara River. Section 1

CONDITIONS.

1. The term of lease is twenty-one years, with the option of renewal for a further period of twenty-one years at a rent to be fixed by valuation, and improvements being secured to lessee as provided by "The Land Act, 1892," section 182. Each lessee is required to make the declaration as per form printed below.

2. No person can lease more than one run. 3. Residence on small grazing-runs is compulsory, and commences within three years in bush or swamp land, and within one year in open or partly open land, unless the lessee obtain the consent of the Land Board to reside on

lessee obtain the consent of the Land Board to reside on other land in his occupation. 4. Permanent improvements must be effected equal to one year's rental by the end of the first year, two years' rental by the end of the second year, and four years' rental at the end of the sixth year; and on bush land, in addition thereto; improvements must be made to the value of 10s. an acre if first-class land, or of 5s. an acre if second-class land. 5. One half-year's rent and £1 1s. for the lease, must be paid immediately the application is declared success-ful; the rent to be paid half-yearly in advance during the term of the lease.

the term of the lease. 6. The lessee has no right to purchase any part of the land; but he can select 150 'acres around the homestead through which no road can be taken or other public privilege exercised without compensation.

DECLARATION.

I, of * , do solemnly and sincerely declare-1. That I am of the age of seventeen years and upwards. 2. That I am the person who, subject to the provisions of "The Land Act, 1892," am desirous of becoming the pur-chaser of a lease of t

3. That I am purchasing such lease solely for my own use and benefit, and not directly or indirectly for the use or benefit of any other person or persons whatever.
4. That I am not already the holder of any such lease in any part of the colony, nor have I any interest in any such

les

ase. 5. That I am not the holder of any run under Part VI. of

5. That I am not the holder of any run under fatt of the the aforesaid Act, nor have I any interest in any such run. 6. That I do not own any freehold land or land held by lease or license of any kind whatever anywhere in the colony, either by myself or jointly with any other person, which, exclusive of the land I am now purchasing the lease of, will exceed in area 1,000 acres. And I make this solemn declaration conscientiously be-

lieving the same to be true, and by virtue of an Act of the General Assembly of New Zealand intituled "The Justices of the Peace Act, 1882." (Signature.)

(Signature.) Declared at , this day of , 189 , before me— , a Justice of the Peace in and for the Colony of New Zealand.

* Place of abode or occupation. + Here specify.

J. W. A. MARCHANT, Commissioner of Crown Lands.

Section in Ongo Survey District, Wellington, for Lease by Public Auction.

District Lands and Survey Office, Wellington, 7th November, 1899. L by public auction, at the Survey Office, Wanganui, on Wednesday, the 3rd January, 1900.

SCHEDULE.

WELLINGTON LAND DISTRICT .- KIWITEA COUNTY.

License to occupy under Section 116, "Land Act, 1892."

Survey District.	Section.	Block.	Area.	Upset Annual Rent.		
Ongo	13	XII.	A. R. P. 33 1 0	£ s. d. 3 6 6		

Term: Year to year.

This section is situated in the Otamakapua Block, on the Tapuae Ridge Road. The access is from Feilding and Wai-tuna Village. The section is about twenty-four miles dis-Tapuae Ridge Road. The access is from Feilding and Wai-tuna Village. The section is about twenty-four miles dis-tant from the former and seven miles from the latter by a good dray-road. It comprises hilly land, with a few acres level. The soil is of good quality, resting on papa forma-tion. The forest has suffered from fires; a few rimu, hinau, and tawa trees are still standing. The section is fairly well watered at present by small streams.

1

TERMS AND CONDITIONS OF LEASE. 1. A deposit of a half-year's rent and £1 1s. lease-fee must be paid on the fall of the hammer. 2. Possession will be given on the day of sale. 3. The Commissioner of Crown Lands may at any time 5. The commissioner of the least one particular the set of the least of t

resume possession of the whole or any portion of the land

comprised in the license. 4. The licensee shall have no right to compensation either for any improvements that may be placed upon the land, or on account of the aforesaid resumption, nor for any other

on account of the alteresaid resumption, not for any other cause. 5. The licensee shall have no right to sublet, transfer, or otherwise dispose of the land comprised in this license, except with the written consent of the Commissioner of Crown Lands first had and obtained. 6. The land shall not be cropped nor broken up without the written consent of the Commissioner of Crown Lands

7. The licensee shall destroy all rabbits on the land, and

(. The incensee shall destroy all rabbits on the land, and he shall prevent their increase or spread to the satisfaction of the Commissioner of Crown Lands. 8. The licensee shall prevent the growth and spread of gorse, broom, and sweetbriar on the land comprised in his

gorse, broom, and sweetbriar on the land comprised in his license; and he shall with all reasonable despatch remove, or cause to be removed, all gorse, broom, sweetbriar, or other noxious weeds or plants, as may be directed by the Commis-sioner of Crown Lands. 9. The license shall be liable to forfeiture in case the licensee shall fail to fulfil any of the conditions of the said license within sixty days after the date on which the same ought to be fulfilled. J. W. A. MARCHANT, Commissioner of Crown Lands.

Village - homestead Allotments, Otago, open for Lease on Application.

District Lands and Survey Office,

District Lands and Survey Office, Dunedin, 7th November, 1899. THE under-mentioned Crown lands will be open for selection on lease in perpetuity at this office on Wednesday, the 3rd day of January, 1900. If more than one application is received for the same section on the same day, then the order of selection shall be decided by ballot on the following day at 11 a.m.

· _	on.	Block.		Lease in Perpetuity.						
Survey District.	Sectio		Area.	Rent per Acre.	Half-yearly Rent.					
		Cı	LUTHA COUN A. B. P.	ту. s. d.	£ s. d.					

A. R. P. S. d. ± S. d. Glenomaru | 71 | VI. | 7 1 8 | 3 5.2 | 0 12 0 Level land of a light sandy nature, situated at the junction of Catlin's and Owaka Rivers, about one mile and a half from Owaka Post-office and School. Valuation for improvements, payable with application, or immediately the result of the ballot is declared, ±50 2s. 6d.

MANIOTOTO COUNTY.

Maniototo | 29 | XI. | 11 2 11 | 1 0 | 0 6 0 Undulating and level agricultural land; not well watered; situated about ten miles from Naseby and one mile from Waipiata School and Post-office by good road.

CLUTHA COUNTY.

Woodland	48	VII.	28	1	0	0	7.2	0	8 5	
"	49	"	16	1	0	0	7.2	0	4 10	
"		"	27	3	0		7.2	0	85	
"	51	"	29				7.2		90	
Heavy bush land of fair quality; watered; situated ten										
miles from Owaka and seventeen miles from Glenomaru										
Deilmor atof	100									

Railway-station. Warepa ... | 60 | I. | 27 0 36 | 0 96 | 0 10 10 Hilly land, partly bush and partly open; soil fair; watered. Distance from Waitapeka Railway-station, eight miles. J. P. MAITLAND. miles.

Commissioner of Crown Lands.

Lands in Auckland District open for Sale or Selection.

District Lands and Survey Office, Auckland, 17th October, 1899. THE under-mentioned Crown lands will be open for sale or selection, in terms of section 136 of "The Land Act, 1892," either for cash, for occupation with right of purchase, or for lease in perpetuity, at the option of the selector, on and after Wednesday, the 13th day of December, 1899.

SCHEDULE.

AUCKLAND LAND DISTRICT. Second-class Land.

					Secon	id-c	class .	Lan	d.											
County.	County. District. Section.			Block. Area.			C	Cash	Price.		Occupation with Right of Purchase : Rent, 5 per Cent.			Ÿ	Lease in Perpetuity : Rent, 4 per Cent.					
							Per A	cre.	Total 1	Price.		Rent r Acre.	Hal 1	lf-ye Rent	arly •		ent Acre.		lf-ye Rent	arly
Situated road.	Herekino at Herekino S	ettlement	t, and con	48 aprises	s miz) ced	10 l-fore	0 sta:	nd ope) () en la	0 nd,	6 with s	0 ome	12 swa	mp	0 . A	.CC055	0 by	for	8 med
"	Herekino Whangape	16 60		76	0 16		10	0	38 0	0	0	6	0	19	0	0	4·8	0	15	3
	at Herekino, a	ing agjoin	VII.	arboui	n e	теп \	eran	y op		α.	•	4.5	•	0	e 1	Δ	3.6		7	c
Hokianga	Whangape y mixed-forest	land of f	vii. ain analit	- 00 04 T	U U Ioral	rin	a dat	10	10 10	0	0	4.9	U	9	0	U	9.0	U	1	0
Mangonui Šituated	at Takahue Sered. About 8	30 32 ettlement,	$\mathbf{X}\mathbf{\hat{V}}.$	50 50 s from	0 (0 (Vict) tori	7 10 ia Va	6 0 lley	$18 15 \\ 25 0$	i 0 0 0 out or	0 0 ne-h	4.5 6 alf mi	0 0 xed	9 12 fore	6 6 st;	0 0 land	3·6 4·8 1 of f	0 0 air c	7 10 qual	6 0 lity,
Whangarei	Mangakahia land and well	18	XI.	204	0 0) j	ŭ 10	0	102 (ad fro) 0 m W	0 han	6 garei.	2	11	0	0	4·8	2	0	10
Whangarei	Ruarangi* acres forest, }	91 and 92	••	226	00		7	6	84 15	0	0	4·5	2 from	2 n M	6 ang	0 apai	3∙6 bv ro	1 ad.	14	0
	Hukerenui																		1	8
Good cl	ay soil, of sand	ly format	ion and v	well w	ater	ed ;	; gen	eral	ly hea	vy n	ixe	d fore	st, v	\mathbf{vith}	sor	ne s	mall	tota	ra	and
scattered kay	ri-trees. Situ	ated ten i	miles fror	n Hikı	aran	gi]	Railw	ay-s	station	•										
Broken	Komokoriki* and, covered v ve miles from	vith mixe	d forest;	104 clay s	0 0 oil, ε) ind	8 I well	0 1 wa	41 12 tered.	0 Sit	0 uate	4·8 ed thre	1 e n	0 niles	10 fro:	m P	3∙84 'ost-of	0 fice,	16 Ko	8 mo-
Manukau		62																		
tains totara,	rimu, rata. S	ituated ei	ghteen m	iles fr	om H	2ap	akur	a R	ailway	-stati	on.	•								
Whakatane	Waimana* d forest land o	314 f fair ana	··· lity For	288 ur mil	00 esfr		7 Ohiv	6 : wa	108 Ö	0	0	4.5	2	14	0	0	3.6	2	3	3
Raglan Broken	Onewhero forest land; vo	2	ÍX.	372	0 0	Π.	11	0 19	204 12 tuated	0 ten :	0 mile	6·6 s fron	a On	2 newł	4 nero	0 Pos	5 28 t-offic	4 e, ar	1 nd f	10 lour
mues from E	ort Waikato.					* T	Parish													
						. 1					GЕ	RHAI	RD J	мŲЛ	ELI	ER		-		

Commissioner of Crown Lands.

Rural Land in the Auckland Land District open for Sale or Selection.

District Lands and Survey Office, Auckland, 7th November, 1899. THE under-mentioned Crown lands will be open for sale or selection, in terms of section 136 of "The Land Act, 1892," either for cash, for occupation with right of purchase, or for lease in perpetuity, at the option of the selector, on and after Wednesday, 10th January, 1900.

SCHEDULE.

AUCKLAND LAND DISTRICT.

First-class Land.

County. District.		Section.	Block.	Ares.	Cash	Price.	Occupation with Right of Purchase : Rent, 5 per Cent.	Lease in Perpetuity: Bent, 4 per Cent.		
County.	District.	DIOCE.		A168.	Per Acre.	Total Price.	Rent per Half-yearly Acre. Rent.	Rent per Half-yearly Acre. Rent.		
Otamatea	Tokatoka	85	XI .	а. в. р. 77 2 0	£ s. d. 2 10 0	£ s. d. 193 15 0	s. d. £ s. d. 2 6 4 17 0	s. d. £ s. d. 1 11.8 3 17 6		

Rich reclaimed swamp land, accessible from Raupo Wharf and Tokatoka.

GERHARD MUELLER,

Commissioner of Crown Lands.

Pastoral Runs, Southland Land District, for Lease by Public Auction.

District Lands and Survey Office, Invercargill, 7th November, 1899. OTICE is hereby given that leases of the under-mentioned pastoral runs will be submitted to public auction, at this office, on Monday, the 8th day of January, 1900, at 11 o'clock a.m.

SCHEDULE. SOUTHLAND LAND DISTRICT. Pastoral Land under Part VI. of "The Land Act, 1892."

County.	Run No.	Survey District.		Area.	Upset Annual Rental.	Term.
Wallace Lake and Southland	427 441 438 and 452	Titiroa Manapouri Eyre North, Eyreside, Mavor Hill	a, and Black	3,200 acres 2,600 " 55,690 "	£ s. d. 5 0 0 2 10 0 5 0 0	14 years. 14 <i>"</i> 12 <i>"</i>

Run No. 427 is fairly level open country, covered with fern and tussock. Distance, about forty-five miles from Mossburn Railway-station

Run No. 441 is covered with fern and tussock; mostly open ridgy country. Distance, about forty-five miles from Mossburn Railway-station. Runs No. 438 and 452 (grouped) are high broken country, about twenty-one miles from Queenstown.

Possession will be given on 1st March, 1901. The purchaser must deposit a statutory declaration, as required by section 195 of "The Land Act, 1892," and pay the sum of the half-year's rent and the license-fee on the fall of the hammer. Valuations for improvements must be paid to the Receiver of Land Revenue, Invercargill, before the licensee will be let into possession.

D. BARRON, Commissioner of Crown Lands.

Land in Southland District open for Sale or Selection.

District Lands and Survey Office, Invercargill, 7th November, 1899. THE under-mentioned Crown lands will be open for sale or selection, in terms of section 136 of "The Land Act, 1892," either for cash, for occupation with right of purchase, or for lease in perpetuity, at the option of the selector, on and after Thursday, the 25th January, 1900.

				SOUTHLANI	HEDULE. D LAND DISTRICT. -class Land.	•			
County.	District.	Section.	Block.	Area.	Cash Price.		Occupation with Right of Purchase: Bent, 5 per Cent.	Lease in]	Perpetuity: per Cent.
					Per Acre. Total 1	Price.	Bent Half-yearly per Acre. Rent.	Rent per Acre.	Half-yearly Rent.
Southland	Otama	194	II.]	A. B. P. 22 0 24	£ s. d. £ s. 1 0 0 22 3		s. d. £ s. d. 10 011 1	s. d.	£ s. d. 0 8 10

Land light; and somewhat gravelly; broken with old lignite workings. Position good, at junction of two roads. Accessible by good road, about thirteen miles from Gore. Weighted with £54, valuation for improvements, consisting of house, fencing, &c.

D. BARRON. Commissioner of Crown Lands,

Crown Lands in Waiau Township, Canterbur trict, for Lease by Public Tender.

District Lands and Survey Office, Christchurch, 28th September, 1899. NOTICE is hereby given that written tenders will be received at the District Lands and Survey Office, Christchurch, up to 12 noon on Wednesday, the 27th December, 1899, for the leases of the under-mentioned Crown lands, subject to the provisions of "The Public Reserves Act, 1881," and "The Land Act, 1892." In the event of no tender being received at the time named for any of the lots, they will remain open for lease on application at the upset rentals and for the terms stated herein.

herein.

SCH	EDULE.
WAIAU	TOWNSHIP.

Sections Nos.	Block.	Survey District.	Area.		Upset Annual Rental.			Term.	
1 to 6, Town	XIII.	Waiau	<u>м</u> . 1	в. 2	р. 0	£	s. 7	d. 6	Yrs. 7
Block I. 1 to 6, Town Block II.		"	1	2	0	0	7	6	7
1 to 7, Town Block III.	"	"	1	3	8	0	9	0	7
Town Blk. XX.		"		1	24		2	0	7
5, 7, 9, 10, 11, 13, and 15 to 20, Town Block XVII.	"	"	3	0	0	0	15	0	5

TERMS AND CONDITIONS OF LEASE.

1. Tenders must be accompanied by marked cheque or money-order for the amount of twelve months' rent, to gether with £1 is lease-fee in each case.

2. Possession will be given on the day of acceptance of tender.

3. The leases will be for the terms stated in the Schedule, dating in each case from 1st January, 1900. 4. The Commissioner of Crown Lands may at any time

resume possession of the land comprised in the lease, or any portion thereof, by giving to the lessee three months' notice in writing of his intention so to do in the case of the sections in Block XVII., Waiau Township, or twelve months' notice in the case of the other blocks.

5. The lessee shall have no right to compensation either for any improvements that may be placed upon the land, nor on account of the aforesaid resumption, nor for any other cause.

6. The lessee shall have no right to sublet, transfer, or otherwise dispose of the whole or any portion of the land comprised in the lease except with the written consent of the Commissioner of Crown Lands first had and obtained.

7. The land shall be used for grazing purposes only, and shall not be broken up or cropped without the written con-sent of the Commissioner of Crown Lands first had and obtained.

8. The lessee shall destroy all rabbits on the land, and shall prevent their increase or spread to the satisfaction of the Commissioner of Crown Lands.

9. The lessee shall prevent the growth and spread of gorse, broom, and sweetbriar on the land comprised in the lease; and he shall, with all reasonable despatch, remove or cause to be removed all gorse, broom, sweetbriar, or other noxious weeds or plants, as may be directed by the Commissioner of Crown Lands.

10. The rent shall be payable in advance, free of all deductions whatsoever.

11. The lease shall be liable to forfeiture in case the lessee shall fail to fulfil any of the conditions of the said lease within sixty days after the date on which the same ought to be fulfilled.

12. In respect of Waiau Town Block XX., the right is reserved in favour of the local body to enter upon the land at any time for the purpose of constructing any protective works that may be necessary to prevent encroachment by the river in the vicinity of the said block.

SIDNEY WEETMAN. Commissioner of Crown Lands.

Canterbury Land Dis- | Land for Lease by Public Tender, Hawke's Bay Land District.

District Lands and Survey Office,

Napier, 30th October, 1899. Notice is hereby given that the under-mentioned section will be open for lease by public tender up to 4 o'clock p.m. on Thursday, the 28th December, 1899.

SCHEDULE.

HAWKE'S BAY LAND DISTRICT .- WOODVILLE SURVEY DISTRICT

Block.	Section.	Area.	Upset Annual Rental.		
XIV.	18	а. в. р. 73 2 0	£ s. d. 14 16 0		

The section, known as the "Ferry Reserve," is situated within five miles of Woodville, on the main road from that blace to Palmerston North, at the entrance to the Manawatu Gorge. The section is of limestone formation, undulating, and well watered. Good soil, carrying mixed light bush and scrub, with patches of native grass.

CONDITIONS OF LEASE.

The lease shall be for the term of seven years, com-mencing from the 1st day of January or July following the date of auction.

The lessee is to open up a limestone quarry upon the section within six months from the granting of the lease, and shall sell lime upon the following scale :—

For agricultural purposes— Unslacked lime, at not more than £1 per ton, delivered free on board to farmers' carts or into railway-trucks. Crushed lime, at not more than £1 3s. per ton, delivered free on board to farmers' carts or into railway-trucks.

For building purposes— Unslacked lime, at not more than 2s. 6d. per bag, de-

The lessee also to undertake, if there be demand, to pro-duce an output of not less than 50 tons per month. Tenders must be accompanied with one year's rent, and also £1 1s. for the preparation of lesse.

If the land be again let at the termination of the present lease, the improvements existing thereon which have been effected by the lessee will be valued, and the lease offered weighted with such valuation.

Full particulars may be ascertained at this office. E. C. GOLD SMITH,

Commissioner of Crown Lands.

Village-homestead Allotments, Southland, open for Lease upon Application.

District Lands and Survey Office, Invercargill, 30th October, 1899. THE under-mentioned Crown lands will be open for selection on lease in perpetuity on Thursday, the 21st December, 1899.

If more than one application is received for the same section on the same day, then the order of selection shall be decided by ballot on the following day, at 11 a.m.

SCHEDULE.

SOUTHLAND LAND DISTRICT. Village-homestead Allotments .- First-class Land.

Half-Rent per Acre. Block. Section. Area. yearly Rent.

SOUTHLAND COUNTY .- SEAWARD BUSH TOWNSHIP.

A. R. P. S. d. \pounds S. d. 27, 28 | III. | 10 0 0 | 3 2.4 | 0 16 0 Situated one mile from Tisbury Railway-station. Land nearly flat; covered with light bush; soil fair. Burdened with £3 10s., valuation for improvements, consisting of hut and fencing, and £10 for the timber thereon. Limit of holding. 20 agree in Black III only. holding, 20 acres in Block III. only.

WALLACE COUNTY .- DANIELTOWN TOWNSHIP.

13 | II. | 0 2 33 | 5 7·2 | 0 2 0 Situated about four miles from Riverton Railway-station. Soil good. Burdened with valuation for fencing, £1 10s. Limit of holding, one allotment.

D. BARRON,

Commissioner of Crown Lands.

Southland Land District.-Pastoral Run for Lease by Public | Rural Land in Southland Land District open for Sale or Auction Selection.

District Lands and Survey Office, Invercargill, 30th October, 1899.

NOTICE is hereby given that a lease of the under-mentioned pastoral run will be submitted to public auction, at this office, on Thursday, the 28th day of December, 1899, at 11 o'clock a.m.

SCHEDULE.

SOUTHLAND LAND DISTRICT .- SOUTHLAND COUNTY.

Pastoral Land under Part VI. of "The Land Act, 1892."

Run No.	Survey District.	Area.	Upset Annual Rental.	Term.
529	Waikaia	A. R. P. 4,000 0 0	£ s. d. 16 13 4	12 years.

Situated about two miles from Waikaia. Tussock land with patches of bush and scrub; good, healthy sheep country.

Possession will be given on the day of sale. The pur-chaser must deposit the statutory declaration required by section 195 of "The Land Act, 1892," and pay the sum of the half-year's rent and license-fee on the fall of the hammer.

D. BARRON, Commissioner of Crown Lands.

Public Reserve in the Auckland Land District for Lease by Public Auction.

District Lands and Survey Office.

Auckland, 30th October, 1899. T is hereby notified that the lease for a term of fourteen years of the under-mentioned harbour endowment at North Head, Manukau, will be offered for sale by public auction, at this office, on Friday, the 29th day of December, 1899, at 11 o'clock a.m.

AUCKLAND LAND DISTRICT. Waitemata County.

Manukau Harbour Endowment, North Head: Containing 1,115 acres; upset annual rental, £15, payable half-yearly in advance.

Conditions of Sale.

Conditions of Sale. The right is reserved to resume any portion required for public purposes on giving three months' notice, and making proportionate reduction in rent. The lessee to erect and maintain the boundary-fence between his land and the 93 acres reserve for harbour-light purposes. No timber or other natural bush to be cut or removed without special permission of Harbourmaster.

GERHARD MUELLER,

Commissioner of Crown Lands.

Pastoral Runs, Marlborough, for Lease by Public Auction.

District Lands and Survey Office,

Blenheim, 30th October, 1899.

T is hereby notified that the under-mentioned lands will be offered by auction at the Lands and Survey Office, Blenheim, on Thursday, the 28th day of December, at 11 o'clock a.m.

MARLBOROUGH LAND DISTRICT .-- GORE SURVEY DISTRICT.

Pastoral Licenses under Part VI. of "The Land Act, 1892."

Run No. 105: 200 acres; term, ten years; upset annual rent, £5. Run No. 144: 600 acres; term, ten years; upset annual

rent, £5.

Subject to right to resume any portion for public purposes. One half-year's rent and £1 Is. license-fee in each case must be paid on the fall of the hammer, and the necessary declaration furnished.

Description of Land.

Run No. 105: Broken country; western half in grass, eastern portion covered with scrub. Run No. 144: Very broken country; covered with scrub and light bush, mostly cedar.

C. W. ADAMS, Commissioner of Crown Lands.

District Lands and Survey Office, Invercargill, 30th October, 1899. THE under-mentioned Crown land will be open for sale or selection, in terms of section 136 of "The Land Act, 1892," either for cash, for occupation with right of purchase, or for lease in perpetuity, at the option of the selector, on and after Thursday, the 21st day of December, 1899. 1899.

SCHEDULE.

SOUTHLAND LIAND DISTRICT.—SOUTHLAND COUNTY.—TUTURAU SURVEY DISTRICT.

Section	Block		rea		Righ	upat it of l at, 5]	Purcl	nase:	Lea Re	sein P ent, 4 j	erpet per Ce	uity: nt.
	DIOCR.			•		t per re.		yearly ent.		t per cre.	Half-y Re	
109	VII.	л. 78	к. 2	р. 0	в. 0	d. 6	s. 19	d. 8	s. 0	d. 4·8	в. 15	d. 9

Cash price: Per acre, 10s, ; total price, £39 5s. Situated about thirteen miles from Wyndham Township. Land good black soil, mostly covered with light scrub.

D. BARRON,

Commissioner of Crown Lands.

Reserves in Scarborough Township for Lease by Tender.

District Lands and Survey Office, Wellington, 3rd October, 1899. Lands and Survey Office, Wellington, and the District Lands and Survey Office, Wellington, up to 4 p.m. on Wednesday, the 29th November, 1899, for the leases of the under-mentioned sections. If any sections are un-applied-for on the 29th November, 1899, they will remain open for selection at the upset rentals, and for the terms stated below.

SCHEDULE.

WELLINGTON LAND DISTRICT. Scarborough Township.

Section. Block. Area Annual Rental. в. 1 1 £ d. ▲. 0 0 s. 6 I. 0 Õ 5 066000600 10 0 77555575575 ΤŤ 0 5 3 1 1 1 1 1 1 1 1 1 1 0 0 0 III. 0 7 0000 ıv. 3 0 0 0 0 8 ő. 5 4 00000 VI. 13 0 0 0 13 13 12 vĩı. 60 IX. XII. Õ 0 10 0 7 0 7 0 10 8 1 1 1 1 2 0 0 6 6 0 15 0000 ,, 18 xín. 11 XI. X. 7 Ó 13 1 10 0 94 0 0 1 A ۵

Term, seven years.

These reserves are situated in the Scarborough Township, and, with the exception of Section 94, Block X., which is rough and partly wet, are all level and in grass.

CONDITIONS

1. Tenders must be accompanied by marked cheque or post-office order for six months' rent at the rate offered, together with £1 1s. lease-fee.

2. There are no restrictions or limitations as to the number of sections which one person may lease, and no declaration is required. Residence and improvements are not compulsory. No componention shall be desimed by the not compulsory. No compensation shall be claimed by the lessee, nor shall any be allowed by the Government, on account of any improvements effected by the lessee, nor for any other cause.

Possession will be given on the day of acceptance of tender.

4. The leases shall be for the term of years as specified above, but shall be subject to termination by twelve months' notice in the event of the land being required by the Govern-5. The rent shall be payable half-yearly in advance.

Nov. 16.]

6. The lessee shall have no right to sublet, transfer, or otherwise dispose of the land comprised in the lease, except with the written consent of the Commissioner of Crown Lands first had and obtained.

7. The land shall not be cropped nor broken up, except with the consent of the Commissioner of Crown Lands.

The lessee shall destroy all rabbits on the land, and he shall prevent their increase or spread, to the satisfaction of the Commissioner of Crown Lands.

9. The lessee shall prevent the growth and spread of gorse, broom, and sweetbriar on the land comprised in the gorse, broom, and sweetbriar on the land comprised in the lease, and he shall with all reasonable despatch remove, or cause to be removed, all gorse, sweetbriar, broom, or other noxious weeds or plants, as may be directed by the Com-

notatous weeds or plants, as may be directed by the Com-missioner of Crown Lands. 10. The lease shall be liable to forfeiture in case the lessee should fail to fulfil any of the conditions of the said lease within sixty days after the date on which the same ought to be fulfilled.

Full particulars may be ascertained and plans obtained at this office. J. W. A. MARCHANT, Commissioner of Crown Lands.

Small Grazing-run, Auckland, open for Application.

District Lands and Survey Office, Auckland, 16th October, 1899.

Nuchtana, four October, 1899. N OTICE is hereby given that the under-mentioned small grazing-run will be open for lease on application on and after Wednesday, 13th December, 1899, at the annual rental noted. In the event of more than one application being received on the same day, priority of selection will be decided by ballot on the following day, at 11 a.m.

SCHEDULE.

AUCKLAND LAND DISTRICT .- BAY OF ISLANDS COUNTY. Second-class Pastoral Country.

Ru n .	Blocks.	Survey District.	Are	ea.		Anı Rer		
25	IV. and V.	Kerikeri	а. 3,900	к. 0	р. 0	£ 25	s. 5	d. 0

Open, inferior land; covered in parts with rough grass; situated on sea-coast, and running across to Mangonui Inlet,

Bay of Islands. The run is fairly watered, and easy of access by water from Russell, or by land from Kerikeri.

GERHARD MUELLER,

Commissioner of Crown Lands.

Land in Beaumont Estate, Southland, open for Selection on Lease in Perpetuity.

District Lands and Survey Office, Invercargill, 16th October, 1899. Laplication upon lease in perpetuity, at this office, on Thursday, 7th December, 1899, under the provisions of "The Land Act, 1892," and "The Land for Settlements Act, 1894," and its amendments.

SCHEDULE.

SOUTHLAND LAND DISTRICT. -- WALLACE COUNTY. -- WAIRAKI SURVEY DISTRICT. -- BEAUMONT ESTATE.

First-class Land

Section.	Block.	Area.	Rent per Acre.	Half-yearly Rent.
8	XXIX.	А. В. Р. 391 335	s. d. $3 1\frac{1}{2}$	£ s. d. 30 12 6

Situated about eight miles from Nightcaps. Altitude from 550 ft. to 600 ft. All ploughable. About 130 acres river-flat in English grass. Soil good, but shingly in places. Thirty-five chains river-frontage. About 15 acres swamp, balance low ridges of a strong clay soil, covered with tussock. Good fence on west boundary, of 48 chains, value of half-share £12; on south boundary, 83½ chains, value of half-share £18 14s.; 79 chains on main road, value £27 13s.; and

33 chains of division-fencing, value £6 12s.: total value of improvements, £64 19s. No cash-payment will be required for these improvements.

D. BARRON, Commissioner of Crown Lands.

Small Grazing-runs, Wellington, open for Lease upon Application

District Lands and Survey Office, Wellington, 16th October, 1899. N OTICE is hereby given that the under-mentioned small grazing-runs will be open for lease upon appli-cation, at the District Lands and Survey Office, on and after Wednesday, the 29th November, 1899, at the half-yearly reartile stated rentals stated.

SCHEDULE.

Wellington Land District.—Wanganui County.—Maunga karetu Survey District.—Ngaurukehu B No. 1 Block. -MAUNGA-

First-class Pastoral Country.

Section.	Block.	Area.	Rent per Acre.	Half-yearly Rent.
11 12 30a	XII. XVI.	A. B. P. 281 0 0 320 0 0 502 0 0	s. d. 1 4.5 1 4.5 1 4.5 1 4.5	£ s. d. 9 13 3 11 0 0 17 5 2

Section 11, Block XII., is situated on the Harakeketangi Stream, a branch of the Mangoiwa, which flows into the Hautapu River. The access is from Taihape, which is about twelve miles distant, via Ross's Track to Paengaroa, six miles and three-quarters, about five of which is dray-road; another mile is formed horse-track, and the remain-ing distance is by surveyed road through open country, but unformed. Pack-horses, however, can be taken out to the section at the north-eastern corner. The section com-prises, generally speaking, hilly forest land, with about 15 acres of open fern and flax country on the western boundary, and patches of flat land scattered throughout. The soil is of good quality, 3 in. to 12 in. in depth, resting on papa formation. The forest is of medium size on the spurs, and heavier on the flatter portions, comprising chiefly on pape formation. The forest is of medium size on the spurs, and heavier on the flatter portions, comprising chiefly matai, maire, rimu, rata, kahikatea, tarata, houhere, &c., with a fairly dense undergrowth of mahoe, rangiora, mako-mako, &c. The section is well watered by small streams. The elevation ranges from about 1,500 ft. to 2,300 ft. above sea-level.

Section 12, Block XII., is situated on the Heretekitangi Stream, on a branch of the Mangoiwa Stream, which flows into the Hautapu River. The access is from Taihape, which is about twelve miles distant, via Ross's Track to Paengaroa, is about twelve miles distant, via Ross's Track to Paengaroa, six miles and three-quarters, about five miles of which is dray-road; another mile is formed horse-track, and the remain-ing distance is by surveyed road through open country, but unformed. However, pack-horses can be taken into the section at the northern corner. The section comprises, generally speaking, hilly forest land, with about 30 acres of open flax and fern country on the western boundary, with patches of flat land scattered throughout. The soil is of good quality, 3 in. to 12 in. in depth, resting on papa formation. The forest is of medium size on the spurs, and heavier on the flatter portions, comprising chiefly matai, maire, rimu, rata, tarata, kahikatea, houhere, &c., with a fairly dense undergrowth of mahoe, rangiora, makomako, &c. The section is fairly well watered by small streams. The elevation ranges from about 1,800 ft. to 2,350 ft. above sea-level. sea-level.

sea-level. Section 30A, Block XVI., is situated on the Mangapapa Stream, adjoining Sommerville Block. The access is from Taihape, which is about thirteen miles distant, $vi\hat{a}$ Ross's Track to Paengaroa, which is mostly dray-road; the remain-ing six miles and a half is open for horse traffic $vi\hat{a}$ Murray's Track and Rongoiti Road to within a quarter of a mile of the south-western portion of the section. The section com-minant granulus graduated hand with a section comthe south-western portion of the section. The section com-prises, generally speaking, hilly forest land, with a small area of flat on the Mangapapa Stream and on the ridge at the north-eastern portion of the section. The soil is of good quality, ranging from 3 in. to 12 in. in depth, resting on papa formation. The forest is of medium size on the ridges and heavy on the flatter land, comprising chiefly matai, maire, rimu, kahikatea, tarata, rata, houhere, &c., with a fairly dense undergrowth of mahoe, rangiora, makomako, &c. The section is well watered by the Mangapapa Stream. The elevation ranges from about 1,700 ft. to 2,450 ft. above sea-level.

J. W. A. MARCHANT. Commissioner of Crown Lands.

Pastoral Runs in the Counties of Ashley, Ashl Waimate for Lease by Public Auction.

District Lands and Survey Office, Christchurch, 3rd October, 1899. N OTICE is hereby given that the under-mentioned pastoral runs will be offered for lease by public auction, at the District Lands and Survey Office, Christ-church, on Wednesday, 22nd November, 1899, at 11 a.m.

SCHEDULE.

PASTOBAL LICENSES UNDER "THE LAND ACT, 1892."

Run No.	Name of Station.	County.	Area.	Upset 2 Ren	Ann tal.	ual	Term of License.
			Acres.	£	s.	d.	Yrs.
136	Part of Broomfield	Ashley	4,160	120	0	0	7
1364	,		830	8	0	Ó	7
136в	"	"	48 1	1	0	0	7
225	Part of Mount Oxford	"	3,900″	61	3	4	14
103	McRae's Station	Ashbur- ton	1,688	50	0	0	10
67	Akatarawa	Waimate	29,200	850	0	0	14
205	Hakateramea River	"	118	15	Ō	Ō	7

Run No. 136, part of the Broomfield Station, is situated on the Mount Grey Range, about nine miles from Amberley Railway-station by metalled and formed road; it is well watered by the sources of the Kowai River, and comprises hilly country ranging from 800 ft. to 3,000 ft. above sea-level. While there is fair tussock feed on the top and slopes of Mount Grey, the lower spurs are principally covered with manuka scrub. manuka scrub

manuka scrub.
 Run No. 136A is situated between the last-mentioned Run No. 136 and the South Kowai River, and comprises open tussock land, about 700 ft. above sea-level.
 Run No. 136B is situated on Crampton's Bush Road, to the eastward of Run No. 136, and comprises manuka-covered land, about 850 ft. above sea-level.
 Run No. 295 is situated on the contrared shapes of Mount

Run No. 225 is situated on the eastward slopes of Mount Oxford, extending across the range from Cooper's Creek to the River Ashley, and comprises country varying in eleva-tion from 1,000 ft. to 4,000 ft. above sea-level, with rocky spurs and clay faces, the greater portion of the country being covered with live and dead standing timber, through which a fire swept in January, 1898. The pastoral license confers upon the holder thereof no rights of felling, splitting, saw-ing, or in any way using or removing any of the live or dead timber upon the land; and the license is offered subject to the rights of any persons now or hereafter to be authorised by the Canterbury Land Board to split or saw timber upon any portions of the lands. Run No. 225 is situated on the eastward slopes of Mount

by the Canterbury Land Board to split or saw timber upon any portions of the lands. Run No. 103 is situated about four miles from Springburn Railway-station, on the south-eastern slopes of Mount Somers. The upper half is rough, broken, rocky country; the front is comparatively low country, fairly well grassed, and easy of access. The run is bounded on three sides by forest, and intersected by deep gullies covered with birch forest. Altitude, from 2,000 ft. to 3,000 ft. above sea-level. Run No. 67, Akatarawa Station, is situated about sixteen miles from Hakateramea Railway-station, South Canter-bury, and consists of high broken country. running up to

bury, and consists of high broken country, running up to 4,150 ft. above sea-level.

Run No. 205 is situated about twenty miles up the Haka-teramea River from the railway-station of that name, and consists of a narrow strip of land lying between the river

and the road. In the event of any of the runs not being sold at the auction, they will immediately thereafter be open for ap-plication at the upset rents herein specified. Special attention is directed to clause 2 of the conditions to be embodied in the license, providing that the licensee shall prevent the destruction or burning of timber or bush on the land comprised in the license. This condition will be strictly enforced.

CONDITIONS.

1. Possession of the runs will be given to the purchaser of the license on the 1st March, 1900, or on approval of application by the Land Board.

plication by the Land Board. 2. No person or company may become the holder of more than one run under Part VI. of "The Land Act, 1892": Provided that the holder of any run under the said Act of a carrying-capacity of less than ten thousand sheep or two thousand head of cattle may become the lessee of an aggre-gate area sufficient to carry such a number of sheep or cattle. The holder of any small grazing-run under Part V.

Ashburton, and of "The Land Act, 1892," shall not be the holder of any run under Part VI. of the said Act." 3. The licenses shall be dated on the 1st March, 1900, or on the 1st March next following the date of selection. 4. The licenses shall be subject to the following conditions among to there size

amongst others :

- The non-research of the subject to the following conditions const others:—

 (1.) That, if the licensee, or any person claiming an interest through or under him, shall make or cause to be made any agreement or contract, or shall give or cause to be given or taken any negotiable security, for the purpose of defeating or evading the provisions of, or shall in any way whatsoever, directly or indirectly, commit or be privy to a fraud upon, "The Land Act, 1892," the license shall be liable to be forfeited and revoked;
 (2.) That the licensee shall prevent the destruction or burning of timber or bush on the land comprised in the license;
 (3.) That the licensee shall prevent the growth or spread of gorse, broom, and sweetbriar on the land comprised in the license and shall with all reasonable speed remove or cause to be removed
- reasonable speed remove or cause to be removed all gorse, sweetbriar, broom, or other noxious weeds or plants, as may be directed by the Com-
- missioner; and (4.) That the licensee shall destroy all rabbits on the (4.) This to be inclusive shall desirely all rabbits on the land comprised in the license, and shall prevent their increase or spread, to the satisfaction of the Commissioner or an officer appointed by him to inspect the ground.
 5. The licensee shall have the exclusive right of pasturage over the lands specified in his license, but shall have no right to the soil, or timber or minerals thereon or therein.
 6. One helf ways a start a license of cf. I. and the specified in the specified

right to the soil, or timber or minerals thereon or therein. 6. One half-year's rent, a license-fee of £1 ls., and the amount of valuation for improvements shall be paid on the fall of the hammer, and the purchaser shall make a declara-tion in terms of section 195 of "The Land Act, 1892." The rent shall be paid half-yearly in advance, on the 1st day of March and the 1st day of September in each year during the term of the license. Should the half-yearly rental at any period not be paid within thirty days, a penalty of 10 per cent. in addition will be enforced. 7. No liability is accepted by or on behalf of the Crown in respect of any fencing existing upon the Crown lands offered for license.

for license.

DECLARATION.

, of , do solemnly and sincerely declare.

acciare,—

That I am the person who, subject to the provisions of
The Land Act, 1892," am desirous of becoming the purchaser of a lease or license of pastoral lands.
That I am purchasing the lease or license of such lands solely for my own use and benefit, and not directly or indirectly for the use or benefit of any other person or persons whomsoever.

That I am not the holder of any lease or license in any part of the colony, nor have I any interest in any lease or license in contravention of section 193 of the said Act.

4. That I am not the holder of a small grazing-run in any part of the colony, nor have I any interest in any such run. And I make this solemn declaration conscientiously be-lieving the same to be true, and by virtue of an Act of the General Assembly of New Zealand intituled "The Justices of the Bears Act 1999" of the Peace Act, 1882." (Signature.)

, this day of , 18 , , a Justice of the Peace in and for the Declared at before me— , a Colony of New Zealand.

SIDNEY WEETMAN

Commissioner of Crown Lands.

Sale of Timber, Auckland Land District.

District Lands and Survey Office, Auckland, 27th August, 1899.

Auckland, 27th August, 1899. NOTICE is hereby given that the under-mentioned kabikatea (white-pine) and kauri timbers, situated on the Tokatoka Marsh lands, Tokatoka Survey District, Otamatea County, will be offered for sale by public auction at the District Lands and Survey Office, Auckland, on Fri-day, the 12th January, 1900, at 11 o'clock a.m.:---52,116 kabikatea-trees, containing about 97,509,000 super-ficial feet.

ficial feet.

ficial feet. 122 kauri-trees, containing about 312,900 superficial feet. Total number of trees, 52,238, containing a total of about 97,821,900 superficial feet. Upset price for the whole of the timber, £24,533 14s.; equal to 6d. per hundred superficial feet for the kahikatea or white-pine, and 1s. per hundred superficial feet for the kauri timber.

have been made available for cultivation by a system of drainage during the last few years.

The timber lands comprise Sections 22 to 29, 34, 41 to 44 49 to 54, Block XI., and Sections 1 to 6, Block XII.- total area, 4,090 acres 1 rood 33 perches.

LAND FOR SAWMILLS, AND SHED AND SITE FOR WHARF.

Land near Wairoa River or on Bascombe's Creek, on which to erect sawmills and sheds, or land for stacking timber, can be obtained under the Land Act by application to the Land Board, and a site for a wharf for shipment of timber may be secured on application to the Marine Department.

FACILITIES FOR SHIPPING THE TIMBER.

The iron tram-line traverses throughout perfectly level The iron tram-line traverses throughout perfectly level ground, and is completed between the points marked A and B on the map (in the pamphlet), a length of one mile and a half, and ready for extension towards point marked C (south-west corner of Section 3, Block XII.), as may from time to time be found expedient to meet the purchaser's require-ments; and, if so desired, the line will also be extended westerly for an additional 10 to 12 chains, to near the mouth the back of the fourth of the fourth of the purchaser of the pur of Bascombe's Creek, to further facilitate the shipment of the timber.

The Kaipara Harbour is one of the best on the west coast of the North Island, and the shipping of timber from it to other ports of New Zealand, to the Australian Colonies, and even to India, has been very brisk during the past ten years, and not unfrequently ten sea.going sailing-vessels and steamers have at the same time been lying in the Kaipara waters awaiting loading, &c. According to the "New Zealand Pilot," the depth of water at the Kaipara entrance ranges from 30 ft. to 33 ft. at low water, a depth quite sufficient for vessels up to 5,000 tons burden. The rise and fall of the tide at the Kaipara entrance averages about 9 ft. There is a great depth of water from the Kaipara Heads to Dargaville, a distance of thirty-six miles, and some of the largest timber-carriers which visited the Kaipara took in their loading at Mangaware, an old settlement close to Dar-The Kaipara Harbour is one of the best on the west coast

their loading at Mangaware, an old settlement close to Dargaville.

CONDITIONS OF SALE.

The purchaser of the kauri and kahikatea (white-pine) timber herein referred to to have the right to convey such timber, and any machinery, material, tools, implements, &c., required for the proper working of the timber, over the Government iron tram-line to its terminus near the mouth of Bascombe's Creek, Northern Wairoa River, free of charge during the period allowed him for the removal of the timber. Government will construct and maintain the tram-line, but the purchaser to provide his own rolling-stock.

One-twentieth of the purchase-money $(\pounds 1, 226 \ 13s. 8d.)$ to be paid in cash or by marked cheque on the fall of the hammer, one-twentieth in one year, one-twentieth in two years, and so on annually until the whole of the purchase-money has been paid. Time allowed for removal of timber: Twenty-one years from the date of purchase.

Time allowed for removal of timber: Twenty-one years from the date of purchase. Wherever sidings are required, Government to provide points, rails, &c., for the first chain of siding from the main line. The construction of any extension beyond the first chain to devolve upon the purchaser. The iron tram-line to be and remain under the control of the community best to the purchaser of the timber the

the Government, but to the purchaser of the timber the priority of right of using it will, if practicable, be always conceded.

Regulations for the most economical and satisfactory working of the tram-line to be mutually agreed upon between the Commissioner of Crown Lands and the purchaser, and to be amended from time to time as the distance for haulage increases and altered circumstances require it.

Purchaser to cut and remove annually at least 4,000,000 superficial feet of the timber purchased, and if the output exceeds 5,000,000 ft. per annum the surplus quantity to be paid for at the rate of 6d. per 100 superficial feet. Such payments to be in reduction of the last annual payment of the purchase-money.

The timber to be cut in a continuous and regular manner, and each section, as soon as cleared of pine (kahikatea) and kauri, must be handed back to Government for disposal for settlement purposes.

In case of a fire in the bush destroying any standing timber during the term of the agreement, an estimate of the damage done shall be made on the written request of the purchaser preferred within a month of the fire, and the value of the timber destroyed shall be calculated on the basis of 6d. per 100 superficial feet, and the loss thus sus-tained, together with the expense of ascertaining such loss, shall be borne in equal shares between the purchaser and the Government.

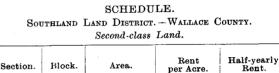
C

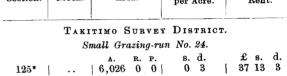
Pamphlet containing description of locality of timber, conditions of sale, and maps may be had on application to any Land Office in New Zealand. GERHARD MUELLER,

Commissioner of Crown Lands.

Small Grazing-runs, Southland Land District, open for Selection.

District Lands and Survey Office, NOTICE is hereby given that the under mentioned small grazing-runs will be open for selection at this office on Thursday, the 23rd November, 1899.





Situated about twenty-eight miles from Mossburn Railway-Shuated about twenty-eight miles from Mossburn Railway-station, and about eight miles from Manapouri Township. Hilly country; soil fair; vegetation, white tussock and fern; gravel formation; height above sea-level, from 600 ft. to 1,400 ft. Burdened with valuation for improvements, £142 7s. 6d., consisting of hut, £25; sheep-yards, £30; and half value of boundary-fencing, £87 7s. 6d.

Situated about five miles from Mossburn Railway station. Land poor, level, and partly swampy; vegetation principally snow-tussock; height above sea-level, about 1,300 ft. Burdened with valuation for fencing, £267 19s.

Small Grazing-run No. 41. III. 13, 14, 15† 1 to 6, 8 to 12 } **IV**. 4,905 0 0 0 2 20 8 9 VI. 1, 25, 6 VII.

Situated about two miles from Mossburn Railway-station. Land partly level and swampy; vegetation principally snow tussock; height above sea level, about 1,300 ft. Burdene Burdened with valuation for fencing, £128.

* Including some unsurveyed land, Mararoa Survey District. † And river-bank reserve adjoining.

D. BARRON.

Commissioner of Crown Lands.

Kauri and Totara Timber, Auckland, for Sale by Public Auction.

District Lands and Survey Office,

Auckland, 7th November, 1899. NOTICE is hereby given that the under-mentioned kauri and totari timber, standing in the Puhipuhi State Forest, Hukerenui Survey District, will be offered for sale by public auction at this office on Friday, the 5th day of Jappary 1900 at 11 a m of January, 1900, at 11 a.m.:

PUHIPUHI STATE FOREST.—HUKERENUI SURVEY DISTRICT.-BAY OF ISLANDS COUNTY.

Lot No. 2, comprising about 11,747,132 superficial feet of kauri timber and 300 totara-trees: total upset price, £6,173 11s. 4d.

26,173 11s. 4d. . One-sixth cash on fall of the hammer and the balance on approved promissory notes as follows: One-sixth of pur-chase-money within two years, two-sixths within four years, and the remaining two-sixths within six years from date of sale. Time allowed for removal of timber, eight years from date of sale.

GERHARD MUELLER. Commissioner of Crown Lands.

THE NEW ZEALAND GAZETTE.

[No. 95

															[-		00
			Traffic	Ret	urns.				[KAIHU	SECT	ION.				
N ^{EW} ZE four corresponding	week	s end	ling 1	4th (s for the for the	PASSENGERS 1st Class 2nd Class		1899 S. R. 8 11 63 97	Tota 4 19	22	8. 10 320		-	28
-	5	KAW	AKA	WA S	ECT	ION.											
Diamurampa		a	1899 F		otal.	s.	1898. R.	Total.	Total		.71 1,09	2 1,20		330	1,958	2,28	58
PASSENGERS, 1st Class 2nd Class		S. 15 120		2	17 220	40 113	18 182	10041. 58 295	Season Tip PARCELS, ET			! N	22 0.		 No	••	5
Total	-	135	10	2 2	237	153	200	353	Parcels Horses	•••	••		0. 12 1		12		
Season Tic			••	••	4		••	0	Carriages Dogs	• • • •	••		 4		•	7	
PARCELS, ETC Parcels	c.,				No. 26		No 31		Total				17		13		<u> </u>
Horses Carriages	••		••		1			2	10081	••	••						
Dogs	•••		••		2		•		GOODS,			1	No.		N	lo.	
Total	••		••		29		38	5	Drays	••	••		••				
Goods,			-		No.		No).	Cattle Calves	• • • •	••		••		•		
Drays	••		••		••		· •		Sheep Pigs	••	••		••		•	i	
Cattle Calves	••		••		••		••		Ŭ	••	••		••			····	<u> </u>
Sheep Pigs	••		••		••		68		Total	••	••	•••••••••	••			1 	
Total	••				•••		68		İ			m .			74		
~~~~			-						Chaff, Lin	1e, &c.		To	18. • •		Ton		
Chaff, Lim	e, åc		••	1	l'ons.		Ton		Wool Firewood	••			12				
Wool	••		••		••				Timber	•••	••	49			76		
Firewood Timber	•••		•••		8		4	ł	Grain Merchand	 ise	•••	1/	5 52		141	5 1	
Grain Merchandi	••		••		122		- 2 150		Minerals			Ŧ	4			6	
Minerals	•••		•		241		958		Total	••		7(	)2		923	2	
Total	••		••	1	371		1,109	)				£					
Revenue,				£		d. 7	£ 21	s. d. 0 9	REVENUE, Passenger Parcels, L	5	*. & Meile	ž 66 7	s. 4 11	d. 7 8	£ 138 11	s. 3 9	d. 0 11
Passengers Parcels, Lu		e, & 1	Mails		34	4	4	12 0	Goods	••	, de mijains	170	2	1	221	8	10
Goods Miscellane			••	10	319 00	7 2	161 0	$   \begin{array}{ccc}     17 & 2 \\     19 & 8   \end{array} $	Miscellane Rents and		 ission	0 15	15 1	7 6	8 13	14 18	11 6
Rents and		missi	on		0 10	õ	1	4 0								· · · · · · · · · · · · · · · · · · ·	
Total	•••		••	£12'	73	8	£189	13 7	Total	••	••	£259	15	5	£393	15	2
	_									AT	OKLAN	D SEC	TION	<b>I</b> .			
	W	HAL	NGAR	EIS	ECTI	ION.			_		1899	).			1898	_	_
D. common Do		s.	1899. R.		otal.	S.	1898. R.	Total.	PASSENGERS 1st Class	.— S. 1,531	R. 4,178	Total 5,70		8. 477	R. 3,660	Tota 5.13	
PASSENGERS, 1st Class 2nd Class		155	146 1,166	5	801 812	187	190 1,012	377	2nd Class	8,529	31,334 35,512	39,86	37,	021	24,312	31,33	38
Total		801	1,312	2,1	113	851	1,202	2,053	Season Tic			1,03			41,912 		
Season Ticl			••		20		•• •	26									-
PARCELS, ETC Parcels	0.,— 		••		No. 93		No 137		PARCELS, ET Parcels	····	••	No 6,12			No. 5,285	5	
Horses	•••		••		••				Horses	••	••	5	5		54	4	
Carriages Dogs	•••		••		 4				Carriages Dogs	••	••	19	4 0		1 146	-	
Total	•••				97		139		Total	•• •		6,37	 ъ		5,486	 3	
	••		-									Ne	····		No		
Goods, Drays	•••		••		No.		Ne 2		Goods, Drays	•• 、		1	4		10	)	
Oattle	•• •		••		22		16 2		Cattle Calves	•• `	••	1, <b>79</b> 12			$1,368 \\ 144$		
Calves Sheep	•••		•••		••		127		Sheep	••	••	6,86	7		7,576	3	
Pigs	••				••		••		Pigs	, ••	••	12	1		141		
Total	••	. •	••		22		147		Total	••	••	8,98	0		9,239	)	
			-	T	ons.		Ton	B.				Ton			Ton		
Chaff, Lime			• •		••		••		Chaff, Lim Wool	10, åc.	••	1,06			1,110 68		
Wool Fi <b>rew</b> ood	••		• •		18		24		Firewood	••	••	30	4		198	3	
Timber Grain	••	•	••		143 127		669 99		Timber Grain	••	••	$2,07 \\ 1,92$			$1,694 \\ 1,049$		
Gran	•••		•••	2	208		204		Merchandi		••	2,83	1		2,499	<b>)</b> .	
Merchandis	se		••	3,7	30		4,190	·	Minerals	••	••	8,00	4		9,180		
Minerals	••	•	-		00		E 400	I	1971 - A 1			10 10	Q		15 700	<b>1</b>	
Minerals Total	••			4,8		<u> </u>	5,186		Total	••	••	16,19			15,798		2
Minerals Total Revenue,	••		-  -	4,8 £ 108	<u>.</u> 6.	å. 7	5,186 £ 99	s. d. 3 4	Total REVENCE, Passengers				8. (	1. 3	15,798 £ 3,586		d. 8
Minerals Total Revenue, Passengers Parcels, Lu		e, & 1	Mails	<b>£</b> 108	<b>s.</b> 3 5 7 9	7 6	£ 99 9	s. d. 3 4 11 5	REVENUE, Passengers Parcels, Lug	 ggage, d	4 z Mails	£ ,413 510	s. ( 19 ( 2 )	32	£ 3,586 498	в. 7 0	8 9
Minerals Total Revenue, Passengers Parcels, Lu Goods			Mails	£ 108 7 786	6. 3 5 7 9 3 11	7	£ 99	s. d. 3 4	Revence, Passengers	ggage, d	4 z Mails	£ ,413 510 ,013	s. 19 2 5 1	32	£ 3,586	в. 7	8
Minerals Total Revenue, Passengers Parcels, Lu		e, & 1	Viails	<b>£</b> 108	s. 3 5 7 9 3 11 7	7 6 5	£ 99 9 826	s. d. 3 4 11 5 19 10	REVENCE, Passengers Parcels, Lug Goods	ggage, ő us	4 z Mails 7	£ ,413 510 ,013	s. ( 19 ( 2 ) 5 1 12 (	3 2 1	£ 3,586 498 6,826	в. 7 0 8 12	8 9 5
Minerals Total Revenue, Passengers Parcels, Lu Goods Miscellaneo		e, & 1	Viails	\$ 108 7 786 1	s. 3 5 7 9 3 11 7 5 17	7 6 5 6	£ 99 9 826 39	s. d. 3 4 11 5 19 10 0 0	REVENCE, Passengers Parcels, Lug Goods Miscellaneo	ggage, d us lommis	t Mails Mails 7	£ ,413 510 ,013 12	s. 19 2 5 11 12 5	3 2 1 7 1	£ 3,586 498 6,826 28	в. 7 0 8 12	8 9 5 1

# 2134

# Nov. 16.]

# THE NEW ZEALAND GAZETTE.

21011 10														
WELLING! Passengers		APIER- 1899. R.	NEW P. Total.	LYMOU 8.	JTH SE( 1898. R.	CTION. Total.	GREY	MOU S.	TH-BI 1899 R.	RUNNI Total		SEC	FION. 1898. R.	Total.
1st Class 2nd Class	2,633	18,862	20,995	2,567	16,968 60,304	19,535 72,932	1 assinglis,	3. 75 794	276 4,512	35.	1	70	230 3,932	<b>30</b> 0 <b>4,6</b> 98
Total	15,660	82,708	98,368	15, 195	77,272	92,467	Total	869	4,788	5,657	7	836	4,162	4,998
Season Ti	ckets	•••	1,647		•••	1,462	- Season Tickets	3		58	8			53
PARCELS, ET			No.		No.		PARCELS, ETC.,-	-		No			No.	
Parcels	••	••	13,574		12,757		Parcels Horses		 	67( 2	2		745 1	
Horses Carriages	••	••	298 21		301 23		Carriages Dogs		•••	1	3		 20	
Dogs	•••		514		586		Total			68	-		766	
Total	•• *	•••	14,402		13,667		Goods,-		-	N	o.		No	
Goods,— Drays	• ·		No. 29		No. 14		Drays Cattle		••	4	1		2 44	
Cattle Calves	•	• •	1,662 40		$1,709 \\ 17$		Calves		••	•				
Sheep	•	•••	23,208	;	19,999		Sheep Pigs		••	238 · 1			132 26	
Pigs	•••	••	425		250	•	U II		-					
Total	••	••	25,364	l 	21,989	) 	Total			290  Ton			204 Ton	
Chaff, Lin	na <i>k</i> r		Ton: 852		Tons $1,242$		Chaff, Lime &	с.	••	5	4		60	)
Wool	••	•••	279	I	288		Wool Fi <b>rew</b> ood		••	6	1 4		$1 \\ 570$	
Firewood Timber	•••	••	2,968 9,458		$2,720 \\ 7,075$		Timber		••	2,075	5		1,707	,
Grain	• .	• •	4,450	)	2,856		Grain Merchandise		•••	220 353			183 333	3
Merchand Minerals	1×€	• ·	7.226 $5,228$		$6,124 \\ 3,320$		Minerals		•••	10,74			8,938	
Total	••	••	30,456	5	23,625		Totai		•••,	13,50			11,792	
REVENUE,-			£ 10 911	s. å.	£	s. d.	REVENUE, Passengers			ءَ 193	s. 1	d. 0	£ 168	s. d. 4 8
Passenger Parcels, L		& Mails		11 1 1     15 11	$10,086 \\ 1,598$	$\begin{array}{ccc} 10 & 1 \\ 3 & 4 \end{array}$	Parcels, Lugga	ge, å			11 4	3 9	$30 \\ 1,439$	5 1 18 8
Goods	••	••	13,963	$   \begin{array}{ccc}     16 & 6 \\     18 & 2   \end{array} $	11,995	0 9	Miscellaneous			$1,665 \\ 161$	8	9 1	1,439	14 8
Miscellan Rents and		ssion		18 2 19 10	$\begin{array}{c} 251 \\ 1,100 \end{array}$	$     \begin{array}{ccc}       15 & 8 \\       5 & 0     \end{array} $	Rents and Con	imissi	ion	38	9	0	31	14 0
Total	••		327,468	1 6	£25,031	14 10	Total		£	2,074	14	1	£1,806	16 8
					,									
							<b>CDD17</b>	100110	<b>mm</b>		7	TI OR		
		189			N. 1898.		GREY.		1899	Э.			1898.	T . 4 . 1
Passengers 1st Class 2nd Class	,— S. 3,643	189 R. 26,390	99. Total. 30,033	S. 3,842		Totai 26,548 114,059	GREY. PASSENGERS,— 1st Class 2nd Class	MOU S. 51 494		). Total 483	l. 3	ECI S. 35 549		Total. 343 3,111
PASSENGERS 1st Class 2nd Class	,— S. 3,643 19,861	189 R. 26,390 107,254	99. Total. 30,033 127,115	S. 3,842 18,499	1898. R. 22,706	26,548 114,059	PASSENGERS,— 1st Class 2nd Class Total	8. 51 494 545	1899 R. 432	). Total 483 3,140	l. 3 6 5	S. 35	1898. R. 308	343
PASSENGERS 1st Class 2nd Class	, S. 3,643 19,861  23,504	189 R. 26,390 107,254	99. Total. 30,033 127,115	S. 3,842 18,499	1898. R. 22,706 95,560	26,548 114,059	PASSENGERS,— 1st Class 2nd Class Total Season Tickets	S. 51 494 545	1899 R. 432 2,652	$\begin{array}{c} \textbf{3}, \textbf{62} \\ \textbf{7}, \textbf{7}, \textbf{7}, \textbf{7}, \textbf{7}, \textbf{7}, \textbf{7}, \textbf{7}, \textbf{7}, \textbf{7}, \textbf{7}, \textbf{7}, \textbf{7}, \textbf{7}, \textbf{7}, \textbf{7}, \textbf{7}, \textbf{7}, \textbf{7}, \textbf{7}, \textbf{7}, \textbf{7}, \textbf{7}, \textbf{7}, \textbf{7}, \textbf{7}, \textbf{7}, \textbf{7}, \textbf{7}, \textbf{7}, \textbf{7}, \textbf{7}, \textbf{7}, \textbf{7}, \textbf{7}, \textbf{7}, \textbf{7}, \textbf{7}, \textbf{7}, \textbf{7}, \textbf{7}, \textbf{7}, \textbf{7}, \textbf{7}, \textbf{7}, \textbf{7}, \textbf{7}, \textbf{7}, \textbf{7}, \textbf{7}, \textbf{7}, \textbf{7}, \textbf{7}, \textbf{7}, \textbf{7}, \textbf{7}, \textbf{7}, \textbf{7}, \textbf{7}, \textbf{7}, \textbf{7}, \textbf{7}, \textbf{7}, \textbf{7}, \textbf{7}, \textbf{7}, \textbf{7}, \textbf{7}, \textbf{7}, \textbf{7}, \textbf{7}, \textbf{7}, \textbf{7}, \textbf{7}, \textbf{7}, \textbf{7}, \textbf{7}, \textbf{7}, \textbf{7}, \textbf{7}, \textbf{7}, \textbf{7}, \textbf{7}, \textbf{7}, \textbf{7}, \textbf{7}, \textbf{7}, \textbf{7}, \textbf{7}, \textbf{7}, \textbf{7}, \textbf{7}, \textbf{7}, \textbf{7}, \textbf{7}, \textbf{7}, \textbf{7}, \textbf{7}, \textbf{7}, \textbf{7}, \textbf{7}, \textbf{7}, \textbf{7}, \textbf{7}, \textbf{7}, \textbf{7}, \textbf{7}, \textbf{7}, \textbf{7}, \textbf{7}, \textbf{7}, \textbf{7}, \textbf{7}, \textbf{7}, \textbf{7}, \textbf{7}, \textbf{7}, \textbf{7}, \textbf{7}, \textbf{7}, \textbf{7}, \textbf{7}, \textbf{7}, \textbf{7}, \textbf{7}, \textbf{7}, \textbf{7}, \textbf{7}, \textbf{7}, \textbf{7}, \textbf{7}, \textbf{7}, \textbf{7}, \textbf{7}, \textbf{7}, \textbf{7}, \textbf{7}, \textbf{7}, \textbf{7}, \textbf{7}, \textbf{7}, \textbf{7}, \textbf{7}, \textbf{7}, \textbf{7}, \textbf{7}, \textbf{7}, \textbf{7}, \textbf{7}, \textbf{7}, \textbf{7}, \textbf{7}, \textbf{7}, \textbf{7}, \textbf{7}, \textbf{7}, \textbf{7}, \textbf{7}, \textbf{7}, \textbf{7}, \textbf{7}, \textbf{7}, \textbf{7}, \textbf{7}, \textbf{7}, \textbf{7}, \textbf{7}, \textbf{7}, \textbf{7}, \textbf{7}, \textbf{7}, \textbf{7}, \textbf{7}, \textbf{7}, \textbf{7}, \textbf{7}, \textbf{7}, \textbf{7}, \textbf{7}, \textbf{7}, \textbf{7}, \textbf{7}, \textbf{7}, \textbf{7}, \textbf{7}, \textbf{7}, \textbf{7}, \textbf{7}, \textbf{7}, \textbf{7}, \textbf{7}, \textbf{7}, \textbf{7}, \textbf{7}, \textbf{7}, \textbf{7}, \textbf{7}, \textbf{7}, \textbf{7}, \textbf{7}, \textbf{7}, \textbf{7}, \textbf{7}, \textbf{7}, \textbf{7}, \textbf{7}, \textbf{7}, \textbf{7}, \textbf{7}, \textbf{7}, \textbf{7}, \textbf{7}, \textbf{7}, \textbf{7}, \textbf{7}, \textbf{7}, \textbf{7}, \textbf{7}, \textbf{7}, \textbf{7}, \textbf{7}, \textbf{7}, \textbf{7}, \textbf{7}, \textbf{7}, \textbf{7}, \textbf{7}, \textbf{7}, \textbf{7}, \textbf{7}, \textbf{7}, \textbf{7}, \textbf{7}, \textbf{7}, \textbf{7}, \textbf{7}, \textbf{7}, \textbf{7}, \textbf{7}, \textbf{7}, \textbf{7}, \textbf{7}, \textbf{7}, \textbf{7}, \textbf{7}, \textbf{7}, \textbf{7}, \textbf{7}, \textbf{7}, \textbf{7}, \textbf{7}, \textbf{7}, \textbf{7}, \textbf{7}, \textbf{7}, \textbf{7}, \textbf{7}, \textbf{7}, \textbf{7}, \textbf{7}, \textbf{7}, \textbf{7}, \textbf{7}, \textbf{7}, \textbf{7}, \textbf{7}, \textbf{7}, \textbf{7}, \textbf{7}, \textbf{7}, \textbf{7}, \textbf{7}, \textbf{7}, \textbf{7}, \textbf{7}, \textbf{7}, \textbf{7}, \textbf{7}, \textbf{7}, \textbf{7}, \textbf{7}, \textbf{7}, \textbf{7}, \textbf{7}, \textbf{7}, \textbf{7}, \textbf{7}, \textbf{7}, \textbf{7}, \textbf{7}, \textbf{7}, \textbf{7}, \textbf{7}, \textbf{7}, \textbf{7}, \textbf{7}, \textbf{7}, \textbf{7}, \textbf{7}, \textbf{7}, \textbf{7}, \textbf{7}, \textbf{7}, \textbf{7}, \textbf{7}, \textbf{7}, \textbf{7}, \textbf{7}, \textbf{7}, \textbf{7}, \textbf{7}, \textbf{7}, \textbf{7}, \textbf{7}, \textbf{7}, \textbf{7}, \textbf{7}, \textbf{7}, \textbf{7}, \textbf{7}, \textbf{7}, \textbf{7}, \textbf{7}, \textbf{7}, \textbf{7}, \textbf{7}, \textbf{7}, \textbf{7}, \textbf{7}, \textbf{7}, \textbf{7}, \textbf{7}, \textbf{7}, \textbf{7}, \textbf{7}, \textbf{7}, \textbf{7}, 7$	$   \begin{bmatrix}     1. \\     3 \\     6 \\     5 \\     - \\     9 \\     5 \\     - \\     0   \end{bmatrix} $	S. 35 549	1898. R. 308 2,562 2,870	343 3,111 <u>3,454</u> . 83
PASSENGERS 1st Class 2nd Class Total Season Ti PARCELS, ET	9,	189 R. 26,390 107,254 133,644 	99. Total. 30,033 127,115 <u>157,148</u> 3,034 No.	S. 3,842 18,499  22,341	1898. R. 22,706 95,560 118,266  No.	26,548 114,059 140,607 2,497	PASSENGERS,— Ist Class 2nd Class Total Season Tickets PARCELS, ETC.,— Parcels	8. 51 494 545	1899 R. 432 2,652	). Total 483 3,140 	1. $ \begin{array}{ccccccccccccccccccccccccccccccccccc$	S. 35 549	1898. R. 308 2,562 2,870 2,870 No 247	$     343 \\     3,111 \\     \overline{3,454} \\     . 83   $
PASSENGERS 1st Class 2nd Class Total Season Ti	9,	189 R. 26,390 107,254 133,644	99. Total. 30,033 127,115 157,148 3,034	S. 3,842 18,499 22,341	1898. R. 22,706 95,560 118,266	26,548 114,059 140,607 2,497	Passengers,— 1st Class 2nd Class Total Season Tickets Parcels, ETC.,— Parcels Horses	8. 51 494 545	1899 R. 432 2,652 3,084	9. Total 483 3,140 	$\begin{array}{cccc} 1. \\ 3 \\ 6 \\ - \\ 9 \\ 5 \\ - \\ 0 \\ 5. \\ 6 \\ \end{array}$	S. 35 549	1898. R. 308 2,562 2,870 2,870 No 247 7	$     343 \\     3,111 \\     \overline{3,454} \\     . 83   $
PASSENGERS 1st Class 2nd Class Total Season Ti PARCELS, ET Parcels Horses Carriages	,- S. 3,643 19,861 23,504 23,504 ckets ckets	189 R. 26,390 107,254 133,644 	99. Total. 30,033 127,115 157,148 3,034 No. 24,771 471 471	S. 3,842 18,499 22,341	1898. R. 22,706 95,560 118,266  22,878 430 30	26,548 114,059 140,607 2,497	PASSENGERS,— 1st Class 2nd Class Total Season Tickets PARCELS, ETC.,— Parcels Horses	8. 51 494 545	1899 R. 432 2,652 3,084	). Total 483 3,146 	$\begin{array}{cccccccccccccccccccccccccccccccccccc$	S. 35 549	1898. R. 308 2,562 2,870 2,870 No 247	343 3,111 <u>3,454</u> . 83
PASSENGERS 1st Class 2nd Class Total Season Ti PARCELS, ET Parcels Horses		189 R. 26,390 107,254 133,644	99. Total. 30,033 127,115 157,148 3,034 No. 24,771 471 46 812	S. 3,842 18,499 22,341	1898. R. 22,706 95,560 118,266  No. 22,878 430 30 884	26,548 114,059 140,607 2,497	PASSENGERS, — 1st Class 2nd Class Total Season Tickets PARCELS, ETC., — Parcels Horses Carriages	8. 51 494 545	1899 R. 432 2,652 3,084	). Total 483 3,146 	$\begin{array}{cccccccccccccccccccccccccccccccccccc$	S. 35 549	1898. R. 308 2,562 2,870 2,870 No 247 7	$ \begin{array}{r}                                     $
PASSENGEES lst Class Total Season Ti PARCELS, ET PARCELS, ET PARCELS, ET PARCES Carriages Dogs Total		189 R, 26,390 107,254 133,644 	39.         Total.         30,033         127,115         157,148         3,034         No.         24,771         471         46         812         26,100	S. 3,842 18,499 22,341	1898. R. 22,706 95,560 118,266  22,878 430 30 884 24,222	26,548 114,059 140,607 2,497	PASSENGERS, — 1st Class 2nd Class Total Season Tickets PARCELS, ETC., — Parcels Horses Carriages Dogs Total Goods, —	8. 51 494 545	1899 R. 432 2,652 3,084	). Tota) 483 3,144 3,622 86 220 86 220 86 220 86 220 86 220 86 220 86 220 86 220 86 220 86 220 86 	$ \begin{array}{cccccccccccccccccccccccccccccccccccc$	S. 35 549	1898. B. 308 2,562 2,570 2,870	343 3,111 <u>3,454</u> . 83
PASSENGERS 1st Class 2nd Class Total Season Ti PARCELS, ET Parcels Horses Carriages Dogs		189 R, 26,390 107,254 133,644 	99. Total. 30,033 127,115 157,148 3,034 No. 24,771 471 46 812	S. 3,842 18,499 22,341	1898. R. 22,706 95,560 118,266  No. 22,878 430 30 884	26,548 114,059 140,607 2,497	PASSENGERS, — 1st Class 2nd Class Total Season Tickets PARCELS, ETC., — Parcels Horses Carriages Dogs Total Goods, — Drays	8. 51 494 545	1899 R. 432 2,652 3,084 	). Total 483 3,144 3,62 86 No 220  23 23 No	$ \begin{array}{cccccccccccccccccccccccccccccccccccc$	S. 35 549	1898. B. 308 2,562 2,870 2,870 No 247 77 7 13 267	343 3,111 <u>3,454</u> 83
PASSENGERS 1st Class 2nd Class Total Season Ti Parcels, ET Parcels Horses Carriages Dogs Total Goods, Drays Cattle		189 R. 26,390 107,254 133,644   	99. Total. 30,033 127,115 157,148 3,084 No. 24,771 471 466 812 26,100 No. 52 2,278	S. 3,842 18,499 22,341	1898. R. 22,706 95,560 118,266  No. 22,878 430 884 24,222 No. 32 1,980	26,548 114,059 140,607 2,497	PASSENGERS,— 1st Class 2nd Class Total Season Tickets PARCELS, ETC.,— Parcels Horses Carriages Dogs Total Goods,— Drays Cattle Calves	8. 51 494 545	1899 R. 432 2,652 3,084 	). Total 483 3,144 3,622 86 No 220  23 23 No	$ \begin{array}{cccccccccccccccccccccccccccccccccccc$	S. 35 549	1898. B. 308 2,562 2,870 2,870 No 2477 7 13 - 2677 No 2477 7	343 3,111 <u>3,454</u> . 83
PASSENGERS 1st Class 2nd Class Total Season Ti PARCELS, ET Parcels Horses Carriages Dogs Total Goods, Drays		189 R. 26,390 107,254 133,644 	99. Total. 30,033 127,115 157,148 3,034 No. 24,771 471 471 471 46 812 26,100 No. 52	S. 3,842 18,499 22,341	1898. R. 22,706 95,560 118,266  22,878 430 30 884 24,222  1,980 31 55,201	26,548 114,059 140,607 2,497	Passengers,	8. 51 494 545	1899 R. 432 2,652 3,084 	). Total 483 3,144 3,62 86 No 220  23 23 No	$\begin{array}{c} 1. \\ 3 \\ - \\ - \\ 9 \\ - \\ - \\ - \\ - \\ - \\ - \\ -$	S. 35 549	1898. R. 308 2,562 2,870 2,870  13 267 No 247 7  13 267 No 247 7  13 267 No	343 3,111 <u>3,454</u> 83 7 7 
PASSENGERS 1st Class 2nd Class Total Season Ti PARCELS, ET Parcels Horses Carriages Dogs Total Goods, Drays Cattle Calves Sheep Pigs		189 R. 26,390 107,254 133,644    	99. Total. 30,033 127,115 157,148 3,034 No. 24,771 471 471 46 812 26,100 No. 52 2,278 81 60,847 1,926	S. 3,842 18,499 22,341 22,341	1898. R. 22,706 95,560 118,266  22,878 430 300 884 24,222 No. 32 1,980 31 55,201 1,700	26,548 114,059 140,607 2,497	PASSENGERS, — 1st Class 2nd Class Total Season Tickets PARCELS, ETC., — Parcels Horses Carriages Dogs Total Goods, — Drays Cattle Cattle Sheep	8. 51 494 545	1899 R. 432 2,652 3,084 	). Total 483 3,144 3,622 86 No 220  23 No  23	$\begin{array}{cccccccccccccccccccccccccccccccccccc$	S. 35 549	1898. B. 308 2,562 2,870 2,870  13 267 No 267 No 36	343 3,111 3,454 . 83 7 7 8 7 7 8
PASSENGERS 1st Class 2nd Class Total Season Ti PARCELS, ET Parcels Horses Carriages Dogs Total Goods, Drays Cattle Calves Sheep		189 R. 26,390 107,254 133,644   	30.         Total.         30,033         127,115         157,148         3,034         No.         24,771         471         46         812         26,100         No.         52         2,278         81         60,847         1,926         65,179	S. 3,842 18,499 22,341 22,341	1898. R. 22,706 95,560 118,266  22,878 430 30 884 24,222 No. 32 1,980 1,980 55,201 1,700 58,944	26,548 114,059 140,607 2,497	PASSENGERS,	8. 51 494 545	1899 R. 432 2,652 	). Total 48: 3,144 3,62 8( No 220  23 No 25  26	$\begin{array}{cccccccccccccccccccccccccccccccccccc$	S. 35 549	1898. R. 308 2,562 2,870 2,870 2,870  13 267       	343 3,111 3,454 . 83
PASSENGERS 1st Class 2nd Class Total Season Ti Parcels, En Parcels Horses Carriages Dogs Total Goods, Drays Cattle Calves Sheep Pigs Total		189 R. 26,390 107,254 133,644     	99. Total. 30,033 127,115 157,148 3,034 No. 24,771 471 466 812 26,100 No. 52 2,275 81 60,847 1,926 	S. 3,842 18,499 22,341 22,341	1898. R. 22,706 95,560 118,266  22,878 430 30 884 24,222  1,980 31 55,201 1,700 58,944 Tons.	26,548 114,059 140,607 2,497	PASSENGERS,	8. 51 494 545	1899 R. 432 2,652 	). Total 483 3,144 3,62	$\begin{array}{cccccccccccccccccccccccccccccccccccc$	S. 35 549	1898. R. 308 2,562 2,870 2,870       	343 3,111 3,454 . 83
PASSENGEES lst Class 2nd Class Total Season Ti PARCELS, ET PARCELS,	189 R. 26,390 107,254 133,644    	99. Total. 30,033 127,115 157,148 3,034 No. 24,771 471 471 471 472 26,100 No. 52 2,275 81 60,847 1,926 65,179 Tons. 3,340 2,367	S. 3,842 18,499 22,341	1898. R. 22,706 95,560 118,266  22,878 430 30 884 24,222 1,980 31 55,201 1,700 58,944 Tons. 3,722 1,102	26,548 114,059 140,607 2,497	PASSENGERS,- Ist Class 2nd Class Total Season Tickets PARCELS, ETC.,- Parcels Horses Carriages Dogs Total GooDs,- Drays Cattle Sheep Pigs Total Chaff, Lime, & Wool Firewood	8. 51 494 545	1899 R. 432 2,652 3,084 	). Total 483 3,144 3,62  86 No 220  23 No  25  26  26  3	$\begin{array}{cccccccccccccccccccccccccccccccccccc$	S. 35 549	1898. R. 308 2,562 2,870 2,870       	343 3,111 <u>3,454</u> 83 	
PASSENGERS 1st Class 2nd Class Total Season Ti PARCELS, ET Parcels Horses Carriages Dogs Total Goods, Drays Cattle Calves Sheep Pigs Total Chaff, Lim Wool Firewood		189 R. 26,390 107,254 133,644       	30.         30,033         127,115         157,148         3,034         No.         24,771         471         46         226,100         No.         226,100         No.         52         2,278         81         60,847         1,926         65,179         Tons.         3,340	S. 3,842 18,499 22,341 22,341	1898. R. 22,706 95,560 118,266  22,878 430 30 884 24,222 No. 32 1,980 1,980 55,201 1,700 58,944 Tons. 3,722 1,102 2,382	26,548 114,059 140,607 2,497	PASSENGERS,- Ist Class 2nd Class Total Season Tickets PARCELS, ETC.,- Parcels Horses Carriages Dogs Total GooDs,- Drays Cattle Calves Sheep Pigs Total Chaff, Lime, & Wool Firewood Timber 	8. 51 494 545	1899 R. 432 2,652 3,084 	). Total 483 3,140 3,622 86 No 220  23 No  25  266 Too 	$\begin{array}{cccccccccccccccccccccccccccccccccccc$	S. 35 549	1898. R. 308 2,562 2,870 2,870       	343 3,111 <u>3,454</u> 83 
PASSENGERS 1st Class 2nd Class Total Season Ti PARCELS, ET Parcels Horses Carriages Dogs Total Goods, Drays Cattle Calves Sheep Pigs Total Chaff, Lim Wool Firewood Timber Grain		189 R. 26,390 107,254 133,644      	99. Total. 30,033 127,115 157,148 3,034 No. 24,771 471 471 471 26,100 No. 52 2,275 81 60,847 1,926  65,179 	S. 3,842 18,499 22,341 22,341	1898. R. 22,706 95,560 118,266  No. 22,878 430 30 884 24,222  No. 32 1,980 31 55,201 1,700  58,944  Tons. 3,722 1,102 2,382 9,610 18,212	26,548 114,059 140,607 2,497	PASSENGERS,- 1st Class Total Season Tickets PARCELS, ETC.,- Parcels Horses Carriages Dogs Total GooDS,- Drays Cattle Calves Sheep Pigs Total Chaff, Lime, & Wool Firewood Grain Merchandise	8. 51 494 545	1899 R. 432 2,652 3,084 	). Total 483 3,140 3,620	$\begin{array}{cccccccccccccccccccccccccccccccccccc$	S. 35 549	1898. R. 308 2,562 2,870 2,870       	343 3,111 <u>3,454</u> . 83
PASSENGERS 1st Class 2nd Class Total Season Ti PARCELS, ET Parcels Horses Carriages Dogs Total GooDs, Drays Cattle Calves Sheep Pigs Total Chaff, Lin Wool Firewood Timber		189 R. 26,390 107,254 133,644         	99. Total. 30,033 127,115 157,148 3,034 No. 24,771 471 471 472 26,100 No. 52 2,278 81 60,847 1,926 65,179 Tons. 3,340 2,367 2,094 11,682	S. 3,842 18,499 22,341	1898. R. 22,706 95,560 118,266  No. 22,878 430 30 884 24,222  No. 32 1,980 31 55,201 1,700 58,944 Tons. 3,722 1,102 2,382 9,610	26,548 114,059 140,607 2,497	PASSENGERS,— 1st Class 2nd Class Total Season Tickets PARCELS, ETC.,— Parcels Horses Carriages Carriages Total Goods,— Drays Cattle Calves Sheep Pigs Total Chaff, Lime, & Wool Firewood Timber Grain Merchandise Minerals	8. 51 494 545	1899 R. 432 2,652 3,084 	). Total 483 3,144 3,62 84 No 224 84 No 224 84 No 225  23 No 25  266 38 38 38 38 38 38 38 38 38 38 38 38 38 38 38 38 38 38 38 38 38 38 38 38 38 38 38 38 38 38 38 38 38 38 38 38 38 38 38 38 38 38 38 38 38 38 38 38 38 38 38 38 38 38 38 38 38 38 38 38 38 38 38 38 38 38 38 38 38 38 38 38 38 38 38 38 38 38 38 38 38 38 38 38 38 38 38 38 38 38 38 38 38 38 38 38 38 38 38 38 38 38 38 38 38 38 38 38 38 38 38 38 38 38 38 38 38 38 38 38 38 38 38 38 38 38 38 38 38 38 38 38 38 38 38 38 38 38 38 38 38 38 38 38 38 38 38 38 38 38 38 38 38 38 38 38 38 38 38 38 38 38 38 38 38 38 38 38 38 38 38 38 38 38 38 38 38 38 38 38 38 38 38 38 38 38 38 38 38 38 38 38 38 38 38 38 38 38 38 38 38 38 38 38 38 38 38 38 38 38 38 38 38 38 38 38 38 38 38 38 38 38 38 38 38 38 38 38 38 38 38 38 38 38 38 38 38 38 38 38 38 38 38 38 38 38 38 38 38 38 38 38 38 38 38 38 38 38 38 38 38 38 38 38 38 38 38 38 38 38 38 38 38 38 38 38 38 38 38 38 38 38 38 38 38 38 38 38 38 38 38 38 38 38 38 38 38 38 38 38 38 38 38 38 38 38 38 38 38 38 38 38 38 38 38 38 38 38 38 38 38 38 38 38 38 38 38	$\begin{array}{cccccccccccccccccccccccccccccccccccc$	S. 35 549	1898. R. 308 2,562 2,870 2,870 2,870 2,870 13 267 7 7 7 7 7 7 7 7 7 7 7 7 7	343 3,111 <u>3,454</u> . 83
PASSENGEES lst Class Total Season Ti PARCELS, ET PARCELS, ET PARCE		189 R. 26,390 107,254 133,644         	99. Total. 30,033 127,115 157,148 3,034 No. 24,771 471 471 471 472 26,100 No. 52 2,275 81 60,847 1,926 65,179 Tons. 3,340 2,367 2,094 11,682 42,765 30,109	S. 3,842 18,499 22,341 22,341	1898. R. 22,706 95,560 118,266  22,878 430 30 884 24,222 1,980 31 55,201 1,700 58,944 Tons. 3,722 1,102 2,382 9,610 18,212 26,490	26,548 114,059 140,607 2,497	PASSENGERS,- 1st Class Total Season Tickets PARCELS, ETC.,- Parcels Horses Carriages Dogs Total GooDS,- Drays Cattle Calves Sheep Pigs Total Chaff, Lime, & Wool Timber Grain Merchandise	8. 51 494 545	1899 R. 432 2,652 3,084 	). Total 483 3,140 3,620	$\begin{array}{cccccccccccccccccccccccccccccccccccc$	S. 35 549	1898. R. 308 2,562 2,870 2,870       	343 3,111 <u>3,454</u> . 83
PASSENGERS 1st Class 2nd Class Total Season Ti PARCELS, ET Parcels Horses Carriages Dogs Total GooDS, Drays Cattle Calves Sheep Pigs Total Chaff, Lim Wool Firewood Timber Grain Merchand Minerals	 3,643 19,861 23,504 23,504         	189 R. 26,390 107,254 133,644         	99. Total. 30,033 127,115 157,148 3,034 No. 24,771 471 471 466 812 26,100 No. 522 2,278 81 60,847 1,926 65,179 Tons. 3,340 2,367 2,094 11,682 42,765 30,109 30,090 122,447 £	S. 3,842 18,499 22,341 22,341	1898. R. 22,706 95,560 118,266  22,878 430 30 884 24,222 1,980 31 55,201 1,700  58,944 Tons. 3,722 9,610 18,212 26,490 34,058 95,576 £	26,548 114,059 140,607 2,497	PASSENGERS,— 1st Class 2nd Class Total Season Tickets PARCELS, ETC.,— Parcels Horses Carriages Carriages Total Goods,— Drays Cattle Calves Sheep Pigs Total Chaff, Lime, & Wool Firewood Timber Grain Merchandise Minerals	8. 51 494 545	1899 R. 432 2,652 3,084 	). Total 483 3,144 3,622 88 No 224       	$\begin{array}{c} 1. \\ 3 \\ 3 \\ -9 \\ -9 \\ -0 \\ -0 \\ -0 \\ -0 \\ -0 \\ -0$	S. 35 35 349 884 	1898. R. 308 2,562 2,870 2,870 2,870 2,870 13 267 7 7 7 7 7 7 7 7 7 7 7 7 7	343 3,111 <u>3,454</u> . 83
PASSENGERS 1st Class 2nd Class Total Season Ti PARCELS, ET Parcels Horses Carriages Dogs Total GooDs, Drays Cattle Calves Sheep Pigs Total Chaff, Lim Wool Firewood Timber Grain Merchand Minerals Total REVENUE, Passenger		189 R. 26,390 107,254 133,644        	$\begin{array}{c} \begin{array}{c} \text{P9.} \\ \text{Total.} \\ 30,033 \\ 127,115 \\ \hline \\ 157,148 \\ \hline \\ 3,034 \\ \hline \\ \text{No.} \\ 24,771 \\ 471 \\ 471 \\ 476 \\ 812 \\ \hline \\ 26,100 \\ \hline \\ \hline \\ 26,100 \\ \hline \\ \hline \\ 812 \\ \hline \\ 26,100 \\ \hline \\ \hline \\ 812 \\ \hline \\ 26,100 \\ \hline \\ \hline \\ 812 \\ \hline \\ 812 \\ \hline \\ 812 \\ \hline \\ 812 \\ \hline \\ 812 \\ \hline \\ 812 \\ \hline \\ 812 \\ \hline \\ 812 \\ \hline \\ 812 \\ \hline \\ 812 \\ \hline \\ 812 \\ \hline \\ 812 \\ \hline \\ 812 \\ \hline \\ 812 \\ \hline \\ 812 \\ \hline \\ 812 \\ \hline \\ 812 \\ \hline \\ 812 \\ \hline \\ 812 \\ \hline \\ 812 \\ \hline \\ 812 \\ \hline \\ 812 \\ \hline \\ 812 \\ \hline \\ 812 \\ \hline \\ 812 \\ \hline \\ 80, 920 \\ \hline \\ \hline \\ 122,447 \\ \hline \\ \\ \hline \\ 16,387 \\ \hline \end{array}$	S. 3,842 18,499 22,341 22,341 	1898. R. 22,706 95,560 118,266  No. 22,878 430 30 884 24,222 No. 32 1,980 55,201 1,700 58,944 Tons. 3,722 2,382 9,610 18,212 2,382 9,610 18,212 2,576 2,576 2,576 2,576 2,576 2,576 2,576 2,576 2,576 2,576 2,576 2,576 2,576 2,576 2,576 2,576 2,576 2,576 2,576 2,576 2,576 2,576 2,576 2,576 2,576 2,576 2,576 2,576 2,576 2,576 2,576 2,576 2,576 2,576 2,576 2,576 2,576 2,576 2,576 2,576 2,576 2,576 2,576 2,576 2,576 2,576 2,576 2,576 2,5776 2,5776 2,5776 2,5776 2,5776 2,5776 2,5776 2,5776 2,5776 2,5776 2,5776 2,5776 2,5776 2,5776 2,5776 2,5776 2,5776 2,5776 2,5776 2,5776 2,5776 2,5776 2,5776 2,5776 2,5776 2,5776 2,5776 2,5776 2,5776 2,5776 2,5776 2,5776 2,5776 2,5776 2,5776 2,5776 2,5776 2,5776 2,5776 2,5776 2,5776 2,5776 2,5776 2,5776 2,5776 2,5776 2,5776 2,5776 2,5776 2,5776 2,5776 2,5776 2,5776 2,5776 2,5776 2,5776 2,5776 2,5776 2,5776 2,5776 2,5776 2,5776 2,5776 2,5776 2,5776 2,5776 2,5776 2,5776 2,5776 2,5776 2,5776 2,5776 2,5776 2,5776 2,5776 2,5776 2,5776 2,5776 2,5776 2,5776 2,5776 2,5776 2,5776 2,5776 2,5776 2,5776 2,5776 2,5776 2,5776 2,5776 2,5776 2,5776 2,5776 2,5776 2,5776 2,5776 2,5776 2,5776 2,5776 2,5776 2,5776 2,5776 2,5776 2,5776 2,5776 2,5776 2,5776 2,5776 2,5776 2,5776 2,5776 2,5776 2,5776 2,5776 2,5776 2,5776 2,5776 2,5776 2,5776 2,5776 2,5776 2,5776 2,5776 2,5776 2,5776 2,5776 2,5776 2,5776 2,5776 2,5776 2,5776 2,5776 2,5776 2,5776 2,5776 2,5776 2,5776 2,5776 2,5776 2,5776 2,5776 2,5776 2,5776 2,5776 2,5776 2,5776 2,5776 2,5776 2,5776 2,5776 2,5776 2,5776 2,5776 2,5776 2,5776 2,5776 2,5776 2,5776 2,5776 2,5776 2,5776 2,5776 2,5776 2,5776 2,5776 2,5776 2,5776 2,5776 2,5776 2,5776 2,5776 2,5776 2,5776 2,5776 2,5776 2,5776 2,5776 2,5776 2,5776 2,5776 2,5776 2,5776 2,5776 2,5776 2,5777777777 2,5776 2,5777777777777777777777777777777777777	26,548 114,059 140,607 2,497	PASSENGERS,	S. 51 494 545	1899 R. 432 2,652 3,084 	D. Total 483 3,144 3,622 86 No 222  23 No 23 No 225  266 700  80 683 2,15 £ 299	$\begin{array}{c} 1. \\ 3 \\ 3 \\ - \\ 9 \\ - \\ 9 \\ - \\ 5 \\ - \\ 0 \\ - \\ 0 \\ - \\ - \\ 0 \\ - \\ - \\ -$	S. 35 349 884 	1898. R. 308 2,562 2,870 2,870  2,870       	343 3,111 3,454 . 83
PASSENGEES 1st Class Total Season Ti PARCELS, ET PARCELS, ET PARCELS, ET PARCES Carriages Dogs Total Goods, Drays Cattle Calves Sheep Pigs Total Chaff, Lin Wool Firewood Timber Grain Merchand Minerals Total	, S. 3,643 19,861 23,504 cokets co.,            	189 R. 26,390 107,254 133,644        	$\begin{array}{c} \begin{array}{c} \text{P9.} \\ \text{Total.} \\ 30,033 \\ 127,115 \\ \hline \\ 157,148 \\ \hline \\ 3,034 \\ \hline \\ \text{No.} \\ 24,771 \\ 471 \\ 471 \\ 476 \\ 812 \\ \hline \\ 26,100 \\ \hline \\ \hline \\ 26,100 \\ \hline \\ \hline \\ 812 \\ \hline \\ 26,100 \\ \hline \\ \hline \\ 812 \\ \hline \\ 26,100 \\ \hline \\ \hline \\ 812 \\ \hline \\ 812 \\ \hline \\ 812 \\ \hline \\ 812 \\ \hline \\ 812 \\ \hline \\ 812 \\ \hline \\ 812 \\ \hline \\ 812 \\ \hline \\ 812 \\ \hline \\ 812 \\ \hline \\ 812 \\ \hline \\ 812 \\ \hline \\ 812 \\ \hline \\ 812 \\ \hline \\ 812 \\ \hline \\ 812 \\ \hline \\ 812 \\ \hline \\ 812 \\ \hline \\ 812 \\ \hline \\ 812 \\ \hline \\ 812 \\ \hline \\ 812 \\ \hline \\ 812 \\ \hline \\ 812 \\ \hline \\ 812 \\ \hline \\ 80, 920 \\ \hline \\ \hline \\ 122,447 \\ \hline \\ \\ \hline \\ 16,387 \\ \hline \end{array}$	S. 3,842 18,499 22,341 22,341 	1898. R. 22,706 95,560 118,266  22,878 430 30 884 24,222 1,980 31 55,201 1,700  58,944 Tons. 3,722 9,610 18,212 26,490 34,058 95,576 £	26,548 114,059 140,607 2,497 5. d. 8 3 19 2 10 10	PASSENGERS,- 1st Class 2nd Class Total Season Tickets PARCELS, ETC.,- Parcels Horses Carriages Dogs Total GOODS,- Drays Cattle Calves Sheep Pigs Total Chaff, Lime, & Wool Firewood Firewood Grain Merchandise Minerals REVENUE,- Parcels, Lugga Goods	S. 51 494 545	1899 R. 432 2,652 3,084 	<ul> <li>D. Total 483 3,140</li> <li>3,620</li> <li>3,620</li> <li>3,620</li> <li>3,620</li> <li>3,620</li> <li>200</li> <li>20</li></ul>	$\begin{array}{c} 1. \\ 3 \\ 3 \\ -9 \\ -9 \\ -0 \\ -0 \\ -0 \\ -0 \\ -0 \\ -0$	S. 35 349 684  d. 1 5 0	1898. R. 308 2,562 2,870 2,870       	343 3,111 3,454 3,454 
PASSENGERS 1st Class 2nd Class Total Season Ti PARCELS, ET PARCELS, ET Parcels Horses Carriages Dogs Total Goods, Drays Cattle Calves Sheep Pigs Total Chaff, Lim Wool Firewood Timber Grain Merchand Minerals Total REVENUE, Passenger Parcels, L Goods Miscelland	,	189 R. 26,3900 107,254 133,644       	$\begin{array}{c} \begin{array}{c} \text{P9.} \\ \text{Total.} \\ 30,033 \\ 127,115 \\ \hline 157,148 \\ \hline 3,034 \\ \hline \\ 8,034 \\ \hline \\ 8,034 \\ \hline \\ 9,034 \\ \hline \\ $	S. 3,842 18,499 22,341 22,341 	$\begin{array}{c} 1898.\\ R.\\ 22,706\\ 95,560\\ \hline \\ 118,266\\ \hline \\ 22,878\\ 430\\ 30\\ 884\\ \hline \\ 24,222\\ 1,980\\ 31\\ 55,201\\ 1,700\\ \hline \\ 88,944\\ \hline \\ \hline \\ 70ns.\\ 3,722\\ 1,980\\ 31\\ 55,201\\ 1,700\\ \hline \\ 89,961\\ \hline \\ 15,99\\ 2,816\\ 95,576\\ \hline \\ g\\ 15,199\\ 2,816\\ 32,161\\ 676\\ \end{array}$	26,548 114,059 140,607 2,497 5. d. 8 3 19 2 10 10 7 7	PASSENGERS,— Ist Class Total Season Tickets PARCELS, ETC.,— Parcels Horses Carriages Dogs Total GooDS,— Drays Cattle Cattle Catves Sheep Pigs Total Chaff, Lime, & Wool Firewood Firewood Timber Grain Merchandise Minerals Total	S. 51 494 545	1899 R. 432 2,652 3,084 	D. Total 483 3,144 3,622 88 No 224       	$\begin{array}{c} 1. \\ 3 \\ 3 \\ - 9 \\ - 9 \\ - 5 \\ - 9 \\ - 5 \\ - 0 \\ - 5 \\ - 0 \\ - 5 \\ - 0 \\ - 1 \\ - 5 \\ - 1 \\ - 5 \\ - 0 \\ - 1 \\ - 5 \\ - 0 \\ - 1 \\ - 5 \\ - 0 \\ - 1 \\ - 5 \\ - 0 \\ - 1 \\ - 5 \\ - 0 \\ - 1 \\ - 5 \\ - 0 \\ - 1 \\ - 5 \\ - 0 \\ - 1 \\ - 5 \\ - 0 \\ - 1 \\ - 5 \\ - 0 \\ - 1 \\ - 5 \\ - 0 \\ - 1 \\ - 5 \\ - 0 \\ - 1 \\ - 5 \\ - 0 \\ - 1 \\ - 5 \\ - 0 \\ - 1 \\ - 5 \\ - 0 \\ - 1 \\ - 5 \\ - 0 \\ - 1 \\ - 5 \\ - 0 \\ - 0 \\ - 1 \\ - 5 \\ - 0 \\ - 0 \\ - 1 \\ - 5 \\ - 0 \\ - 0 \\ - 0 \\ - 0 \\ - 0 \\ - 0 \\ - 0 \\ - 0 \\ - 0 \\ - 0 \\ - 0 \\ - 0 \\ - 0 \\ - 0 \\ - 0 \\ - 0 \\ - 0 \\ - 0 \\ - 0 \\ - 0 \\ - 0 \\ - 0 \\ - 0 \\ - 0 \\ - 0 \\ - 0 \\ - 0 \\ - 0 \\ - 0 \\ - 0 \\ - 0 \\ - 0 \\ - 0 \\ - 0 \\ - 0 \\ - 0 \\ - 0 \\ - 0 \\ - 0 \\ - 0 \\ - 0 \\ - 0 \\ - 0 \\ - 0 \\ - 0 \\ - 0 \\ - 0 \\ - 0 \\ - 0 \\ - 0 \\ - 0 \\ - 0 \\ - 0 \\ - 0 \\ - 0 \\ - 0 \\ - 0 \\ - 0 \\ - 0 \\ - 0 \\ - 0 \\ - 0 \\ - 0 \\ - 0 \\ - 0 \\ - 0 \\ - 0 \\ - 0 \\ - 0 \\ - 0 \\ - 0 \\ - 0 \\ - 0 \\ - 0 \\ - 0 \\ - 0 \\ - 0 \\ - 0 \\ - 0 \\ - 0 \\ - 0 \\ - 0 \\ - 0 \\ - 0 \\ - 0 \\ - 0 \\ - 0 \\ - 0 \\ - 0 \\ - 0 \\ - 0 \\ - 0 \\ - 0 \\ - 0 \\ - 0 \\ - 0 \\ - 0 \\ - 0 \\ - 0 \\ - 0 \\ - 0 \\ - 0 \\ - 0 \\ - 0 \\ - 0 \\ - 0 \\ - 0 \\ - 0 \\ - 0 \\ - 0 \\ - 0 \\ - 0 \\ - 0 \\ - 0 \\ - 0 \\ - 0 \\ - 0 \\ - 0 \\ - 0 \\ - 0 \\ - 0 \\ - 0 \\ - 0 \\ - 0 \\ - 0 \\ - 0 \\ - 0 \\ - 0 \\ - 0 \\ - 0 \\ - 0 \\ - 0 \\ - 0 \\ - 0 \\ - 0 \\ - 0 \\ - 0 \\ - 0 \\ - 0 \\ - 0 \\ - 0 \\ - 0 \\ - 0 \\ - 0 \\ - 0 \\ - 0 \\ - 0 \\ - 0 \\ - 0 \\ - 0 \\ - 0 \\ - 0 \\ - 0 \\ - 0 \\ - 0 \\ - 0 \\ - 0 \\ - 0 \\ - 0 \\ - 0 \\ - 0 \\ - 0 \\ - 0 \\ - 0 \\ - 0 \\ - 0 \\ - 0 \\ - 0 \\ - 0 \\ - 0 \\ - 0 \\ - 0 \\ - 0 \\ - 0 \\ - 0 \\ - 0 \\ - 0 \\ - 0 \\ - 0 \\ - 0 \\ - 0 \\ - 0 \\ - 0 \\ - 0 \\ - 0 \\ - 0 \\ - 0 \\ - 0 \\ - 0 \\ - 0 \\ - 0 \\ - 0 \\ - 0 \\ - 0 \\ - 0 \\ - 0 \\ - 0 \\ - 0 \\ - 0 \\ - 0 \\ - 0 \\ - 0 \\ - 0 \\ - 0 \\ - 0 \\ - 0 \\ - 0 \\ - 0 \\ - 0 \\ - 0 \\ - 0 \\ - 0 \\ - 0 \\ - 0 \\ - 0 \\ - 0 \\ - 0 \\ - 0 \\ - 0 \\ - 0 \\ - 0 \\ - 0 \\ - 0 \\ - 0 \\ - 0 \\ - 0 \\ - 0 \\ - 0 \\ - 0 \\ - 0 \\ - 0 \\ - 0 \\ - 0 \\ - 0 \\ - 0 \\ - 0 \\ - 0 \\ - 0 \\ - 0 \\ - 0 \\ - 0 \\ - 0 \\ - 0 \\ - 0 \\ - 0 \\ - 0 \\ - 0 \\ - 0 \\ - 0 \\ - 0 \\ - 0 \\ - 0 \\ - 0 \\ - 0 \\ - 0 \\ - 0 \\ - 0 \\ - 0 \\ - 0 \\ - 0 \\ - 0 \\ - 0 \\ - 0 \\ - 0 \\ - 0 \\ - 0 \\ - 0 \\ - 0 \\ - 0 \\ - 0 \\ - 0 $	S. 35 349 884  d. 1 5 0 5	1898. R. 308 2,562 2,870 2,870 2,870 2,870 13 267 7 7 7 7 7 7 7 7 7 7 7 7 7	343 3,111 3,454 3,454 
PASSENGEES 1st Class Total Season Ti PARCELS, ET PARCELS, ET PARCELS, ET PARCES Carriages Dogs Total Goods, Drays Cattle Calves Sheep Pigs Total Chaff, Lin Wool Firewood Timber Grain Merchand Minerals Total	,	189 R. 26,390 107,254 133,644         	$\begin{array}{c} \begin{array}{c} \text{P9.} \\ \text{Total.} \\ 30,033 \\ 127,115 \\ \hline 157,148 \\ \hline 3,034 \\ \hline \\ 8,034 \\ \hline \\ 8,034 \\ \hline \\ 9,034 \\ \hline \\ $	S. 3,842 18,499 22,341 22,341 	1898. R. 22,706 95,560 118,266  22,878 430 30 884 24,222 1,980 31 55,201 1,700 58,944 Tons. 3,722 1,102 2,382 9,610 18,212 26,490 34,058 95,576 2,5199 2,816 32,161	26,548 114,059 140,607 2,497 5. d. 8 3 19 2 10 10	PASSENGERS,- 1st Class 2nd Class Total Season Tickets PARCELS, ETC.,- Parcels Horses Carriages Dogs Total GOODS,- Drays Cattle Calves Sheep Pigs Total Chaff, Lime, & Wool Firewood Firewood Grain Merchandise Minerals REVENUE,- Parcels, Lugga Goods	S. 51 494 545	1899 R. 432 2,652 3,084 	<ul> <li>D. Total 483 3,140</li> <li>3,620</li> <li>3,620</li> <li>3,620</li> <li>3,620</li> <li>3,620</li> <li>200</li> <li>20</li></ul>	$\begin{array}{c} 1. \\ 3. \\ 3. \\ 5. \\ 9. \\ 9. \\ 5. \\ 0. \\ \\ \\ \\ \\ \\ .$	S. 35 349 684  d. 1 5 0	1898. R. 308 2,562 2,870 2,870       	343 3,111 3,454 3,454 

2136

# THE NEW ZEALAND GAZETTE.

[No. 95

		WES	STPOR	T SEC	TIC	N.				1	NEI	LSOI	I SEC	FION-	-con	tinue	d.		
_		-	1899.			~	1898.	_						189	-		1896		
PASSENGERS,-	-	s,	R.	Tota		S.	R.	Tot						Tor			Ton		
1st Class 2nd Class		<b>4</b> 569	$102 \\ 3,924$		-	12 535	40 2,696	3,2	52 91	Chaff, Lim	в, <b>&amp;</b> с	3.	••		8 2		48 8		
2110 01866		009	0,944	4,40	0 		2,050	0,2		Wool Firewood	••		••	28			168		
Total		573	4,026	4,59	9	547	2,736	3,2	83	Timber	••		••	20			269		
										Grain			••	16	-		101		
Season Tick	ets		••		8		•	••	15	Merchandi			••	12	7		96	<b>B</b> .	
PARCELS, ETC	.,—			Ne	<b>.</b> .		No	•		Minerals	•••			29	5		585	5	
Parcels	••		••	24	5		309						-						
Horses	••		••	•	•		2			Total	••		••	1,22	U		1,270	)	
Carriages	••		••	•						DRURWER -			-	£	s.	d.	£	s.	đ.
Dogs	••		••		6		0		_	REVENUE, Passengers				227	11	8	220	14 14	9
Total	••		••	25	1		317			Parcels, Lu		ge. &	Mails	16	12	õ	18	10	11
			-							Goods			••	353	4	0	456	14	1
Goods,-				N			No	•		Miscellane			••	18	11	4	53	2	0
Drays	••		••		2		•:			Rents and	Com	miss	ion	12	14	0	8	6	0
Cattle	••		••	•			1			(Tota)				£628	13	0	£757	7	9
Calves Sheep	••		••	•			••			Total	••		••	4040	10	U	~101	•	0
Pigs	••		••	•			••				-				<u> </u>				
B	••			·	-			<u></u>				рī	CTON	SECT	ION				
Total	••		••		2		` 1					11	1899.	GEOI	101	•	1898.		
										PASSENGERS,		S.	R.	Tota	1	<b>S</b> .	R.	Tot	tal.
				Ton			Tons			1 assentias,	_	111	626	73		83	348		131
Chaff, Lime	, &o	,	••	1	2		6			2nd Class		450	1,990	2,44		359	1,462	1,8	
Wool Firewood	••		••	29			246				-								
Timber	••		••	29			240			Total		561	2,616	3,17	7	442	1,810	2,2	252
Grain	•••			10			7			<b>a b</b>									_
Merchandis				21	0		242			Season Tic			••		2	••		•	1
Minerals	••			26,53	6		24,423			PABCELS, ETC					0. ¢		No 56		
			-							Parcels Horses	• ·		••		6		1		
Total	••		••	27,36	3		25,174			Carriages	•••		••		:				
Revenue,-			-	£	8.	d.	£	8.	d.	Dogs	•••		••		4		ii		
Passengers				268	11	6	196	13	4		•								
Parcels, Lu		ze. &	Mails	21	11	8	21	18	11	Totai	••		••	7	0		68	3	
Goods	•••			3,435	5	1	3,283	8	8	-									
Miscellaneo			••	137	18	1	111	3	3	Goods,-					о.		No 1		
Rents and C	omi	nissi	on	40	16	8	36	4	11	Drays Cattle	••		••		6	•	•••		
Total			ā	8,903	18	0	£3,649	9	1	Calves	•••		 						
TOPPI	••		z	0,000	10	v	20,020	0		Sheep				11	6		181	L	
	-									Pigs	• • •		••		•		• •		
		NE		SECT	101		1898.			·			-					<u> </u>	
PASSENGERS, -		<b>S</b> .	1899. R.	Tota	1	S.	1898. R.	Tot	<b>_</b> 1	Total	••		· ·	12	2		189	3	
lst Class	-	36 36	154			65	182		.97					Tor	<b>n</b> o		Tor		
2nd Class		731	2,926			641	2,542	3,1		Chaff, Lim	e ki	~			6 6		288		
			•							Wool					2		17	1	
Total		767	3,080	9,84	7	706	2,674	3,3	80	Firewood	••			25			384		
a m									31	Timber	••				9		1		
Season Tick			••		3		••		91	Grain	••		••	18			338 121		
PARCELS, ETC	.,—			No			No.			Merchandi Minerals	se		••	61 17			204		
Parcels	••		••	25		•	194			THEFT BLASS	••		•• -	11				•	
Horses Carriages	••		••		:		 i		-	Total	••		••	1,38	6		1,358	З.	
Dogs	•••		•••		2		8												
					•••••	<u> </u>				REVENUE,-				£	<b>s</b> .	d.	£	S.	d.
Total	••			27	7		203			Passengers				204	14	0		16	7
			-							Parcels, L	ugga	ge, &	<b>MA118</b>	15 285	5 0	4 11		10 14	9 9
GUODS,-				N			No			Goods Miscellane	•••		••	200 48	3	4		19	3
Drays	•••		••		1		••			Rents and		misei	ion	65	7	ō	52	3	ŏ
Cattle Calver	•••		••		•		· · ·			LUCATOR CELLU	<del></del>		-						
Sheep	•••		•• •	•			2			Total	••			£618	10	7	£518	4	4
			••	3	3					1				A	. C. I	FIFE	,		
Pigs	••																		
Pigs Total	••		-	-	4		2		<u> </u>	Railway D			Accoun	tant, l	New	Zeala	nd Rai	lway	78.

# Nov. 16.]

## N.Z.R.-FINANCIAL YEAR 1899-1900.

RAILWAY WORKING ACCOUNT, showing the Revenue and Expenditure to the Termination of the Four-weekly Period ending 14th October, 1899.

· · ·	Miles		B	EVI	en u R			Ξ	XPE	NI	DITURE.				Twel Ebiod		AO1	TALY		
Section.	open for Traffic.	Four-we	eekl	y.	Total to Dat			Four-we	ekly	y.	Tota to Da			Per Cent. of Revenue.	Reve pe Mile Rail	er e of		Expe tu per M Rail	ire [ile	of
		£		d.	£	e	a.	£	s.	ð.	£	s.	a.		£	8.	d.	£	5.	d.
North Island,-	8	127	8. 3	а. 8	835					7				$125 \cdot 21$	193			242	18	0
Kawakawa	21	930	0 11	8 4	6,570			667		7				68.52	581				2	C
Whangarei	17	259		5	3,092	3	3				2,384	16	4	77.12	337	16	0	260	10	6
Kaihu	327	12,279	5		82,503	10	4			Ť		17	3	70.50	<b>4</b> 68	11	4	330	7	2
Auckland	521	12,213	0	5	02,000	10	-	0,000		1	,		1				- 1			
Wellington-Napier- New Plymouth	451	27,468	1	6	192,872	17	6	21,910	17	6	149,760	2	1	77.65	794	4	4	616	13	7
Total	824	41,064	17	4	285,874	4	11	31,395	5	0	215,861	14	1	75.51						
MIDDLE ISLAND,																	10	400	-	~
Hurunui-Bluff	1,173	61,150	0	8					11	2	293,963			63.24						
Greymouth-Brunner	8	2,074	14	1	15,518					2	6,625		9	42.69	3,602	11		1,537		
Greymouth-Hokitika	24	878	1	1	5,666					2	3,586	17	6		438		3			
Westport	31	3,903		0	30,795								6				4			
Nelson	23	628		0	5,676									135.63			1	621		
Picton	21	618	10	7	5,531	11	4	964	0	2	5,394	15	0	97.53	489	3	9	477	T	ę
Total	1,280	69,253	17	5	528,048	5	4	52,575	3	7	329,571	15	3	62.41						
Grand total	2,104	110,318	14	9	813,922	10	3	83,970	8	7	545,433	9	4	67.01						

CORRESPONDING PERIOD LAST YEAR.

North Island,		£	ŝ.	d.	£	з.	d.	£	s.	d.	£		d.	_	£		d.		s.	
Kawakawa	8	· 189	13	7	1,123	10	10							141.76			5	369		
Whangarei	18	995	6	2	7,002	9							5				7	405		
Kaihu	17	393	15	2	4,739	10	3							54.01				279		
Auckland	312	11,284	<b>2</b>	4	77,886	5	<b>5</b>	7,689	14	6	55,954	17	$5^{\circ}$	71.84	463	12	2	333	1	3
Wellington-Napier-																~			0	-
New Plymouth	451	25,031	14	10	182,377	10	3	19,921	6	2	139,921	5	10	76.72	751	0	0	576	3	Э
-				-					4 77			15	,	74.68						
Total	806	37,894	12	1	273, 129	6	5	28,650	17	8	203,960	19	1	14.00			1			
																	- [			
MIDDLE ISLAND,-																				
Hurunui-Bluff	1.142	52,774	18	4	405,069	18	0	35,739	8	11	267,066	16	7	65.93	658	14	8	434	6	2
Greymouth-Brunner		1,806		8	11,902		2				7,372		4	61.94	2,763	0	3	1,711		-
Greymouth-Hokitika							11						6	65.77	405	14	9	266		
Westport	31	3,649		1			11	1,657	18	10	11,519	11	0	39.83	1,732	16	2	690		-
Nelsor	23	757			5,518						7,960		0	144.25	445	12	4	642		
Pictor	21	518		4	4,249			738	3	0	5,019	3	2	118.12	375	15	11	443	17	5
				;.						;	-		i				1			
Potal	1,249	60,259	8	4	460,908	5	4	40,678	12	2	302,387	4	7	65 61						
Grand total	2,055	98,154	0	5	734,037	11	9	69,329	9	10	506,347	19	8	68·98	:		ļ			

A. C. FIFE, Accountant, New Zealand Railways.

Railway Department, 14th November, 1899.

2137

# THE NEW ZEALAND GAZETTE.

[No. 95

COMPABATIVE STATEMENT of TRAFFIC on ALL SECTIONS from 1st April, 1899, to 14th October, 1899.

-			Passen	gers.		Season Tickets.	: i	' Nu	ımbei	L.				·	Number.		
-	First	Class.	Secon	d Class.	Total.	Total.	Parcels.	Horses.	Car- riages.	Dogs.	Total.	Draya, &o.	Cattle.	Calves.	Sheep.	Pigs.	Total.
		1		R. 1,635,134 1,499,546			1				3341,128 314,667				1,252,867 1,080,638		
-	745	30,906	20,148	135,588	187,387	4,544	24,613	490	60	1,298	3 26,461	153	5,473	••	172,234	2,779	179,94
·  -	••	•••	••		••	•• .	••		••	••			••	690	t ••	٠.	••
-	••							••		••					<u> </u>		

Sections.	Chaff, ] åc		Wo	ol.		Firev	vood		Tim	ber.	-	Gr	ain.		Mercha	undise	ə.	Mine	rals.		Total	
1899 <b></b> 1898	Tons 44,570 56,116	0 Ô	17,676	12	0	53,170	0	0	182,510	0	0	452,026	19	0		15 (	0 6	586,681	11 0	)  1	Tons ,710,603 ,430,312	17 0
Increase	••		1,340	16	0	302	0	0	11,428	2	0	196,898	7	0	25,008	16 (	)	56,864	14 0	)	280,291	15 0
Decrease	11,546	0 0		•			•			•			•				Ì	•••			••	

ESTIMATED COST of CONSTRUCTION, ALL LINES, to 31st March, 1899, as furnished by Public Works Department, including Public Works Loan Expenditure on Harbour-works forming Part of the Railway System.

			Section	•				Cost of Opened Li		•	Cost of Unopened 1		86.
منابعة المراجعة الم		,											
								£	8.	d.	£		à.
Kawakawa	• •							91,688	0	0		۰.	u
Whangarei					••			162,058	ŏ	ŏ			
Kaihu								· 70,644	ŏ	ŏ			
uckland					•••			2,370,235	ŏ	ŏ	143,216	0	0
Wellington-N					••	••		3,867,281	ŏ	ŏ	171,079	ŏ	ŏ
Wellington-F	oxton (pri	vate in	nel						v	Ŭ	42,116	ŏ	ŏ
Surveys, Nort											21,611	ŏ	ŏ
Miscellaneou											5,169	ŏ	ŏ
Hurunui-Blu								8,832,421	0	0	77,660	ŏ	ŏ
Freymouth-E								196,972	Õ	õ	15,959	ŏ	ŏ
Greymouth H										· .	127,234	ŏ	ŏ
<b>Freymouth-</b> E		• •						195,549	0	0	,	v	Ŭ
Westport		••						220,773	Ō	0	••		
Westport Ha				••	••			,	•		14,111	0	0
Nelson		•••			••			165,225	0	0	12,537	ŏ	ŏ
Picton	••							206,230	Ō	õ	63,568	ŏ	õ
Stock, Perma			•••						-		33,262	ŏ	ŏ
Stock, A.O.L.			•••								17,988	õ	ŏ
Surveys, Mide					•••						36,213	ŏ	ŏ
Miscellaneou					•••						5,168	ŏ	ŏ
Stock in susp			•••	••	•••	•••		25,000	0	0			v
····			-								···		_
		Total				••		16,404,076	0	0	786,891	0	0

Railway Department, 14th November, 1899.

A. C. FIFE, Accountant, New Zealand Railways.

## 2139

## Natibe Land Court Notices.

#### "The Native Land Court Act, 1894."

Native Land Court Office, Auckland, 10th November, 1899. N OTICE is hereby given that the sitting of the Native Land Court which was notified to be held at Rawene, Hokianga, on the 13th day of November, 1899, has been adjourned to the 22nd day of November, 1899. [Auckland, 99-68.] JAS. W. BROWNE, Registrar.

Application under Section 39 of "The Native Land Court Act, 1894."

Native Land Court Office, Wellington, 14th November, 1899. Notive Land Court Office, Wellington, 14th November, 1899. and report, and that such inquiry will be held at the Courthouse, New Plymouth, on Thursday, the 30th day of November, 1899, or as soon thereafter as the business of the Court will admit. R. C. SIM, Registrar.

THE APPLICATION ABOVE REFERRED TO.

Name of Applicant.	Nature of Application.	Lands affected.		
Titokowaru Taukawa .	. That applicant and his sister, Tungehe, be admitted to share in estate of their mother, Hana Tamihana, deceased	Waimate, Taranaki, Block IV., Subdivision 1, Sections 149 and 133; also Block IV., Section 154, and Block IV., Sections 84, 85, 149, and 154.		

"The Native Land Court Act, 1894."-Sitting of Court adjourned.

Native Land Court Office, Wellington, 14th November, 1899. NOTICE is hereby given that the sitting of the Native Land Court advertised to take place at Otaki on the 28th November, 1899, has been adjourned to the 5th December, 1899, at the same place.

R. C. SIM, Registrar.

"The Native Land Court Act, 1894."-Sitting of Court adjourned.

Native Land Court Office, Wellington, 14th November, 1899. VOTICE is hereby given that the sitting of the Native Appellate Court advertised to take place at Otaki on the 28th November, 1899, has been adjourned to the 5th December, 1899, at the same place.

R. C. SIM, Registrar.

Bankruptcy Kotices.	-
---------------------	---

In Bankruptcy.-In the Supreme Court, holden at Auckhand.

N OTICE is hereby given that EDWARD HOPE, of Parnell, Dentist, was this day adjudged bankrupt; and I hereby summon a meeting of creditors, to be holden at my office, on Friday, the 10th day of November, 1899, at 2.30 o'clock.

JOHN LAWSON, Official Assignee.

Auckland, 3rd November, 1899.

In Bankruptcy.-In the Supreme Court, holden at Gisborne.

NOTICE is hereby given that ALFRED HOWARD JONES, of Gisborne, Saddler, was this day adjudged bank-rupt; and I hereby summon a meeting of creditors, to be holden at my office, on Monday, the 13th day of November, 1899, at 2.30 o'clock.

JOHN COLEMAN, Deputy Official Assignee.

Gisborne, 6th November, 1899.

## In Bankruptcy.

In the matter of "The Administration Act, 1879"; and in the matter of the estate of JOHN MOUAT, late of Waipawa, Labourer, deceased.

Labourer, deceased. T is hereby notified that, in accordance with an order made in the Supreme Court dated the 27th day of October, 1899, the above estate is to be administered by the Deputy Official Assignee in Bankruptcy at Napier; and I hereby give notice to all creditors to send in their proofs of debt to me at my office, Browning Street, Napier, not later than Wednesday, 15th November, 1899. M. W. P. LASCELLES, Deputy Official Assignee.

Deputy Official Assignee.

Napier, 31st October, 1899.

dige - 1

NOTICE is hereby given that ROBERT SULLIVAN, of Napier, Baker, was this day adjudged bankrupt; and I hereby summon a meeting of creditors, to be holden at the Courthouse, Napier, on Tuesday, the 21st day of and 1 heros, at the Courthouse, Napier, on November, 1899, at 2 o'clock. M. W. P. LASCELLES, Deputy Official Assignee.

In Bankruptcy.-In the Supreme Court, holden at Napier.

In Bankruptcy .-- In the District Court of Wanganui, holden at Palmerston North.

N OTICE is hereby given that statements of accounts and balance, sheets in respect of the N OTICE is hereby given that statements of accounts and balance sheets in respect of the under-mentioned estates, together with the report of the Audit Office thereon, have been duly filed in the above Court; and I hereby further give notice that at the sitting of the said Court to be holden on Wednesday, the 6th day of December, 1899, I intend to apply for an order releasing me from the adminis-tration of the said estates. Dated this 14th day of November, 1899. Whiley Brothers, of Manakau, Sawmillers

Dated this 14th day of November, 1899.
Whiley Brothers, of Manakau, Sawmillers.
W. S. Milverton, of Pohangina, Storekeeper.
J. C. R. Isherwood, of Palmerston North, Brewer.
William Ryan, of Palmerston North, Hotelkeeper.
August Hoffman, of Shannon, Hotelkeeper.
P. J. Henley, of Palmerston North, Horse-trainer.
W. M. Jameson, of Palmerston North, Builder.
Gerald Coveney, of Waikanae, Millhand.
Charles Follett, of Marton, Hotelkeeper.
J. F. Griffith, of Awahuri, Labourer.
W. G. Francis, of Palmerston North, Painter.
G. Hayward, of Cheltenham, Labourer.
F. Charles, of Ashhurst, Labourer.
Euke Ward, of Palmerston North, Labourer.
Edward Dougherty, of Rangiwahia, Farmer.
F. R. Young, of Foxton, Commission Agent. F. R. Young, of Foxton, Commission Agent. G. J. SCOTT,

Deputy Official Assignee.

#### In Bankruptcy .- In the District Court, holden at New Plymouth.

NOTICE is hereby given that JOHN STREET, of New Ply-N mouth, but now of Inglewood, Wheelwright, was this day adjudged bankrupt; and I hereby summon a meeting of creditors, to be holden at my office, on Wednes-day, the 22nd day of November, 1899, at 2 o'clock. J. C. DAVIES,

# Deputy Official Assignee.

In Bankruptcy.- In the Supreme Court, holden at Christchurch.

N OTICE is hereby given that JOHN COURTNEY FELTON, of Rangiora, Cabinetmaker, was this day adjudged bankrupt; and I hereby summon a meeting of creditors, to be holden at my office, on the 20th day of November, 1899, at 11 o'clock. G L GREENWOOD

	О. <u>н</u> . (	
11th November, 1899.		Official Assignee.

In Bankruptcy.-In the Supreme Court, holden at Christchurch.

NOTICE is hereby given that WILLIAM BENNETT, of Greenpark, Farmer, was this day adjudged bank-rupt; and I hereby summon a meeting of creditors, to be holden at my office, on the 20th day of November, 1899, at 2 o'clock.

G. L. GREENWOOD 13th November, 1899. Official Assignee.

In Bankruptcy. - In the District Court of Timaru and Oamaru, holden at Timaru.

NOTICE is hereby given that JAMES WATT, of Crickle-N wood, Farmer, was this day adjudged bankrupt; and I hereby summon a meeting of creditors, to be holden at my office, at Arcade, Timaru, on Monday, the 20th day of November, 1899, at 11 o'clock.

ALEX. MONTGOMERY,

Deputy Official Assignee. Timaru, 13th November, 1899.

In Bankruptcy.

Estate of HENRY GRAINGER, of Rangitata Island, Farmer, deceased.

A FIRST and final dividend, of 7s. 6d. per pound, on all accepted proved claims is now payable at my office, Arcade, Timaru.

ALEX. MONTGOMERY, Deputy Official Assignee.

Timaru, 10th November, 1899.

In Bankruptcy.-In the Supreme Court, holden at Dunedin.

NOTICE is hereby given that JOHN CHIRNSIDE, of Bal-clutha. Labourer was this down this down N clutha, Labourer, was this day adjudged bankrupt; and I hereby summon a meeting of creditors, to be holden at my office, on Friday. the 17th day of November, 1899, at my office, or at 2.30 o'clock.

C. C. GRAHAM, Official Assignee.

Dunedin, 10th November, 1899.

In Bankruptcy.-In the Supreme Court, holden at Dunedin.

NOTICE is hereby given that JOSEPH SAMUEL BAYNE, of Tapanui, Labourer, was this day adjudged bank-rupt; and I hereby summon a meeting of creditors, to be holden at my office, on Tuesday, the 21st day of November, 1899, at 2.30 o'clock.

C. C. GRAHAM, Official Assignee.

744

Dunedin, 13th November, 1899.

### Mining Potices.

GOLDEN BELT GOLD-MINING COMPANY (NO LIABILITY).

N OTICE is hereby given that the Office of the above company is situated at Nos. 40 and 41, New Zealand Insurance Buildings, Queen Street, Auckland, and that HENRY GILFILLAN, JUN., is the Manager of the said company. THOMAS MORRIN,

LAWRENCE D. NATHAN, Auckland, 31st October, 1899. 743 UNDER "THE MINING ACT, 1898."

APPLICATION FOR WATER-RACE.

To the Warden of the Hauraki Mining District, at Thames.

PURSUANT to "The Mining Act, 1898," the under-signed Chelmsford Gold-mining Company (Limited), of Auckland, hereby applies for a license for a water-race, as specified in the Schedule hereto, the course whereof has been duly marked out for the purpose. Address for service: Care of A. P. Harper, Solicitor,

Thames. Date and number of miner's right: 2nd November, 1899;

No. 8045. Dated this 6th day of November, 1899.

SCHEDULE.

Locality of the Race, and of its Starting and Terminal Points.	Proposed Term of License.	Length and Intended Course of Hace.	Estimated Time and Cost of Construction.	Mean Depth and Breadth.	Number of Heads to be diverted.	Purpose for which Water is to he used.
Starting from a point on Salvation Creek on Chelmsford S.Q.C., and, after picking up the water of a tributary marked A on the plan, terminates on the special site applied for by the applicant. Pegs marked I.	Forty-two years.	About 2,300 ft.; south-east and then north-east.	Six months; £500.	3 ft. by 3 ft.	Four.	Mining purposes in connection with the Chelmsford B.Q.C.

## CHELMSFORD GOLD-MINING COMPANY (LIMITED) (by its Solicitor, ARTHUR P. HARPER), Applicant.

Precise time of filing of the foregoing application: 6th November, 1899, at 10.50 a.m. Time and place appointed for the hearing of the applica-tion, and all objections thereto: 5th December, 1899, at 10.30 a.m., at the Thames. Objections thereto must be filed in Court and notified to applicant two days before the day so ap

to applicant at least two days before the day so appointed.

C. O. ROBERTS, Pro Mining Registrar.

UNDER "THE MINING ACT 1898 AMENDMENT ACT, 1899."

#### APPLICATION FOR WATER-RACE.

To the Commissioner of Crown Lands, Southland Land District.

DURSUANT to "The Mining Act, 1898," the under-signed Samuel Fletcher, of Gore, Farmer, hereby applies for a license for a water-race as specified in the Schedule hereto, the course whereof has been duly marked out for the purpose. Address for service : At the office of W. F. Inder, Solicitor,

Gore

Date and number of miner's right: 28th August, 1899; No. 7811.

Dated this 31st day of October, 1899.

Nov. 16.

748

749

750

		Schei	ULE.			
Locality of the Race, and of its Starting and Terminal Points.	Proposed Term of License.	Length and Intended Course of Race.	Estimated Time and Cost of Construction.	Mean Depth and Breadth.	Number of Heads to be diverted.	Purpose for which Water is to be used.
On the Peel Creek, Hokonui, near the point where the road to Winton crosses the said creek, and terminating at Section 134, Hokonui.	Twenty-one years.	Twenty miles; east and west.	Тwo years; £2,500.	4 ft. by 5 ft. 6in.	Wenty heads : viz., 8 heads from Coneburn, 8 heads from Gordon, and 4 out of Peel Creek.	To work an area of 937 acres of land held by the appli- cant, which he intends to work by means of dredges and hydraulic sluicing, in claims of 100 acres each.

SAMUEL FLETCHER (By his Solicitor, W. F. INDER), Applicant.

Precise time of filing of the foregoing application: 1st November, 1899, at 4.15 p.m. Time and place appointed for the hearing of the applica-tion, and all objections thereto: Tuesday, 12th December, 1899, at 2 p.m., at Courthouse at Gore. Objections thereto must be filed at the Land Office, Invercargill, and notified to applicant at least two days before the day so appointed.

before the day so appointed.

D. BARRON Mining Registrar.

### Land Transfer Act Potices.

NOTICE is hereby given that the several parcels of land hereinafter described will be been also been also been also been also been also been also been also been also been also been also been also been also been also been also been also been also been also been also been also been also been also been also been also been also been also been also been also been also been also been also been also been also been also been also been also been also been also been also been also been also been also been also been also been also been also been also been also been also been also been also been also been also been also been also been also been also been also been also been also been also been also been also been also been also been also been also been also been also been also been also been also been also been also been also been also been also been also been also been also been also been also been also been also been also been also been also been also been also been also been also been also been also been also been also been also been also been also been also been also been also been also been also been also been also been also been also been also been also been also been also been also been also been also been also been also been also been also been also been also been also been also been also been also been also been also been also been also been also been also been also been also been also been also been also been also been also been also been also been also been also been also been also been also been also been also been also been also been also been also been also been also been also been also been also been also been also been also been also been also been also been also been also been also been also been also been also been also been also been also been also been also been also been also been also been also been also been also been also been also been also been also been also been also been also been also been also been also been also been also been also been also been also been also been also been also been also hereinafter described will be brought under the provisions of "The Land Transfer Act, 1885," unless caveat be

visions of "The Land Transfer Act, 1885," unless caveat be lodged forbidding the same within one month from the date of the Gazette containing this notice. 795, 796, 797, and 799. MARY ANN MUIR.—Sections 261, 262, 263, and 265, Hawera Survey District, containing 213 acres 1 rood 23 perches. Occupied by Applicant. Diagrams may be inspected at this office (Plan 1367). Dated this 11th day of November, 1899, at the Lands Registry Office, New Plymouth. R. L. STANFORD,

R. L. STANFORD. District Land Registrar.

NOTICE is hereby given that the several parcels of land hereinafter described will be brought under the provi-sions of "The Land Transfer Act, 1885," unless caveat be lodged forbidding the same within one month from the date of the *Gazette* containing this notice. 801. PRISCILLA COAD.—Part of Sections 1455 and 1481, Town of New Plymouth, containing 1 rood 1 perch. Unoccupied.

Unoccupied.

Diagrams may be inspected at this office (Plan 1393). Dated this 8th day of November, 1899, at the Lands Registry Office, New Plymouth.

R. L. STANFORD

District Land Registrar.

VIDENCE of the loss of certificate of title, Vol. xii., folio 49, in favour of ROBERT PENDERGUAST, D folio 49, in favour of ROBERT FENDERGUADI, of Pokeno, Settler, for Allotment 179, Parish of Maungata-whiri, having been lodged with me, and application made to issue a provisional certificate of title, notice is hereby given of my intention to issue a provisional certificate of title accordingly at the expiration of fourteen days after the date of the Gazette containing this notice. date of the Gazette containing this notice. Dated this 4th day of November, 1899, at the Lands

Dated this ten usy Registry Office, Auckland. EDWIN BAMFORD

District Land Registrar.

745

D

746

747

742

N OTICE is hereby given that the several parcels of land hereinafter described will be brought under the pro-visions of "The Land Transfer Act, 1885," unless caveat be lodged forbidding the same within one month from the date of the Gazette containing this notice. 3589. ELIZABETH HOLT, MARTHA FENTON, ELEANOR PIERCE, HARRY CONNELL, ISABELLE ANNIE WILLIAMS, WILLIAM JAMES SPEIGHT, JAMES WILLIAM TIBBS, and CHERIE TEMPLER. —Part of Allotment 9, Section 3, Suburbs of Auckland, containing 3 acres and 17 perches. Unoccupied. 3590. ISABELLE ANNIE WILLIAMS.—Part of Allot-ments 8 and 9, Section 3, Suburbs of Auckland, containing 32 perches. Occupied by Harry Connell. 3591. MARTHA FENTON.—Part of Allotments 8 and 9, Section 3, Suburbs of Auckland, containing 29 perches. Occupied by Professor Egerton. 3592. HARRY CONNELL.—Part of Allotments 8 and 9, Section 3, Suburbs of Auckland, containing 33 perches.

Section 3, Suburbs of Auckland, containing 33 perches. Occupied by Applicant. 3593. ELIZABETH HOLT.—Part of Allotments 8 and

3693. ELIZABETH HOLT.—Part of Allotments 8 and 9, Section 3, Suburbs of Auckland, containing 31 perches. Occupied by Applicant. 3594. WILLIAM JAMES SPEIGHT and JAMES WILLIAM TIBBS.—Part of Allotment 8, Section 3, Suburbs of Auckland, containing 30 perches. Unoccupied. 3595. THE CAMPBELL AND EHRENFRIED COM-PANY (LIMITED) and OWEN KELLY and EDWARD FRANCIS KELLY.—Allotments 1, 2, 3, 4, 5, 6, Section 34, Village of Onehunga, containing 12 acres 1 rood 24 perches. Occupied by Applicants and Tenants. 3610. SIR ALEXANDER MEADOWS RENDEL and JAMES MEADOWS RENDEL.—Allotment 1, Section 5, Suburbs of Auckland, containing 5 acres 2 roods 31 perches. Partly occupied by tenants under lease.

Partly occupied by tenants under lease. Diagrams may be inspected at this office. Dated this 11th day of November, 1899, at the Lands Registry Office, Auckland.

EDWIN BAMFORD,

#### District Land Registrar.

A PPLICATION having been made to me to register a discharge of Memorandum of Mortgage No. 3669, from CHRISTOPHER GRAY to ANNE FILE, over Lot 5, deposited Plan No. 82, being portion of Allotment 38A of the Township of Gisborne, contained in certificate of title, Vol. x., folio 126, and evidence having been lodged of the loss of the outstanding duplicate of the said memorandum of mortgage, I hereby give notice that I intend to dispense with the production of the said memorandum of mortgage, and give effect to the said discharge as requested, unless caveat be lodged forbidding the same within fourteen unless caveat be lodged forbidding the same within fourteen days from the date of the *Gazette* containing this notice. Dated this 11th day of November, 1899, at the Lands Registry Office, Gisborne.

C. H. WALTER DIXON, Assistant District Land Registrar.

A PPLICATION having been made to me for the issue of a provisional certificate of title in the name of WATSON FEATHERSTON BRAMWELL, of Feilding, Storekeeper, for part Lot 2 of Section 184A, Plan No. 161, Town of Feilding, being the land comprised in certificate of title, Vol. xcviii., folio 193, and evidence having been lodged of the loss of the said certificate of title, I hereby give notice that I will issue the provisional certificate of title as re-quested unless caveat be lodged forbidding the same on or before the 1st day of December, 1899. Dated this 13th day of November, 1899, at the Lands Registry Office, Wellington.

Registry Office, Wellington.

W. STUART District Land Registrar.

NOTICE is hereby given that the several parcels of land hereinafter described will be brought under the pro-visions of "The Land Transfer Act, 1885," unless caveat be lodged forbidding the same on or before the 18th day of

December, 1899. 2930. ANNIE MAUD RUTHERFURD. — 25 perches, parts Section 69, City of Wellington. Occupied by Applicant.

Diagrams may be inspected at this office. Dated this 15th day of November, 1899, at the Lands Registry Office, Wellington.

W. STUART. District Land Registrar.

N OTICE is hereby given that the several parcels of land hereinafter described will be brought under the pro-visions of "The Land Transfer Act, 1885," unless caveat be lodged forbidding the same within one month from the date of the *Gazette* containing this notice. 8598. WILLIAM BIRDLING. — 109 acres 2 roods 15 perches, Rural Sections 1320, 1329, 1330, and 1382,

753

752

Block II., Halswell Survey District. Occupied by Applicant

Section 26, Borough of Linwood. Unoccupied.
Section 26, Borough of Linwood. Unoccupied.
Section 26, Borough of Linwood. Unoccupied.
Section 26, Borough of Linwood. Unoccupied.
Section 26, Borough of Linwood. Unoccupied.
Section 26, Borough of Linwood. Unoccupied.
Section 26, Borough of Linwood. Unoccupied.
Section 26, Borough of Linwood. Unoccupied.
Section 26, Borough of Linwood. Unoccupied.
Section 26, Borough of Linwood. Unoccupied.
Section 26, Borough of Linwood. Unoccupied.
Section 26, Borough of Linwood. Unoccupied.
Section 26, Borough of Linwood. Unoccupied.
Section 26, Borough of Linwood. Unoccupied.
Section 26, Borough of Linwood. Unoccupied.
Section 26, Borough of Linwood. Unoccupied.
Section 26, Borough of Linwood. Unoccupied.
Section 26, Borough of Linwood. Unoccupied.
Section 26, Borough of Linwood. Unoccupied.
Section 26, Borough of Linwood. Unoccupied.
Section 26, Borough of Linwood. Unoccupied.
Section 26, Borough of Linwood. Unoccupied.
Section 26, Borough of Linwood. Unoccupied.
Section 26, Borough of Linwood. Unoccupied.
Section 26, Borough of Linwood. Unoccupied.
Section 26, Borough of Linwood. Unoccupied.
Section 26, Borough of Linwood. Unoccupied.
Section 26, Borough of Linwood. Unoccupied.
Section 26, Borough of Linwood. Unoccupied.
Section 26, Borough of Linwood. Unoccupied.
Section 26, Borough of Linwood. Unoccupied.
Section 26, Borough of Linwood. Unoccupied.
Section 26, Borough of Linwood. Unoccupied.
Section 26, Borough of Linwood. Unoccupied.
Section 26, Borough of Linwood. Unoccupied.
Section 26, Borough of Linwood. Unoccupied.
Section 26, Borough of Linwood. Unoccupied.
Section 26, Borough of Linwood. Unoccupied.
Section 26, Borough of

Survey District. Occupied by Applicant. Diagrams may be inspected at this office. Dated this 14th day of November, 1899, at the Lands Registry Office, Christchurch. G. G. BRIDGES, District Land Registrar.

NOTICE is hereby given that the parcel of land hereinafter described will be brought under the pro-visions of "The Land Transfer Act, 1885," unless caveat visions of be lodged forbidding the same within one calendar month from the date of publication hereof. Section 6, Block LXXVIII., Town of Oamaru.— ANDREW GRAY, Applicant. Occupied by John Vernor.

No. 4324.

Diagram may be inspected at this office. Dated this 13th day of November, 1899, at the Lands Registry Office, Dunedin.

H. TURTON District Land Registrar.

Pribate Abbertisement.

In the matter of "The Foreign Companies Act, 1884"; and in the matter of the Dunlop Pneumatic Tire Company of Australasia (Limited).

Australasia (Limited). N OTICE is hereby given that by power of attorney under the common seal of the above company, dated the 10th day of October, 1899, EBENEZER H. JAMES, of Lich-field Street, Christchurch, Agent, was appointed attorney of the said company in the Colony of New Zealand, and that the Office or place of business of the said company is at 128, Lichfield Street, in the City of Christchurch. Dated this 6th day of November, 1899. E. H. JAMES, Attorney in New Zealand for the Dunlop Pneumatic Tire Company of Australasia (Limited).

(Limited)

DUNCAN AND COTTERILL, Solicitors, Christchurch 737

THE NEW ZEALAND OFFICIAL YEAR-BOOK, 1899

**Oontaining latest information**, Historical, Political, Official, Statistical, Industrial, Commercial, &c.; Digest of Landlaws and Description of Land Districts.

DIAGRAMS AND ILLUSTRATIONS.

Prices: Paper cover, 1s.; cloth boards, 2s. Copies will be sent post-free to England or any British possession on receipt of order, with remittance, addressed to the Government Printer, Wellington.

## MAY BE OBTAINED OF ANY BOOKSELLEB.

TO JUSTICES OF THE PEACE AND MEMBERS OF THE LEGAL PROFESSION.

Now ready, royal 8vo, 386 pages.

THE NEW ZEALAND JUSTICE OF THE PEACE. Founded upon the Third Edition of the late Mr. Justice Johnston's work.

> By W. R. HASELDEN, S.M., Barrister-at-Law. CONTENTS,

CONTENTS, Office, Jurisdiction, and Duties of Justices; Law of Evi-dence; Conservation of the Peace; Summary Jurisdiction of Justices by Convictions and Orders, and respecting Indict-able Offences; Appeals, &c.; Indictable Offences; Liabilities and Protection of Justices; Duties of Visiting Justices; Office, Powers, and Duties of Coroners; Police; Civil Juris-diction; and Miscellaneous. Also an Appendix containing a digest of selected cases relating to Justices' duties that have been decided in New Zealand.

Price, cloth boards, 10s.; half calf, 12s. 6d.; full calf, 15s.

Orders may be given to any bookseller or to the under-signed, who will send copies post-free. JOHN MACKAY,

Government Printer.

#### PATENT OFFICE SUPPLEMENT.

SPECIAL Supplement to the New Zealand Gasette is A SPECIAL Supplement to the New Zealand Gasette is now published fortnightly, containing all notices con-cerning patents and trade-marks required by law to be gazetted; also, particulars of lapsed applications for patents, expired letters patent, and other information useful to in-ventors, manufacturers, and others. The Supplement will be issued free to subscribers to the Gasette, and to others on payment of a subscription of ten shillings per annum, pay-able in advance to the Government Printer.

#### THE NEW ZEALAND GAZETTE.

SUBSCRIPTIONS.-The subscription is at the rate of 30s, per annum previous 5 30s. per annum, FATABLE IN ADVANCE. A less period than three months cannot be subscribed for.

Single copies of the *Gazette*, 6d. each. Advertisements are charged at the rate of 6d. per line for the first insertion, and 3d. per line for the second and any subsequent insertion.

Statements under the Mining Act are uniformly charged 23s.

All advertisements should be written on one side of the paper, and signatures, &c., should be written in a legible hand.

The number of insertions required must be written across the face of the advertisement.

The New Zealand Gazette is published on Thursday evening in each week, and notices for insertion must be received by the Government Printer before three o'clock of the day preceding publication

Communications should be addressed to the Government Printer, Wellington, to whom post-office money-orders should be made payable. Cheques should be crossed "Public a/c," and exchange added. Postage or duty-stamps cannot be received in payment from any place at which postal notes or post-office orders are issued.

are issued. Prepayment may be demanded in any case. In order to prevent delay in publication a sufficient remittance should accompany every advertisement. Any surplus will be re-turned with receipted account.

Apportunit				
APPOINTMENTS	••	••	••	2121, 2125
BANKRUPTCY NOTICES	• ·			2139
CROWN LANDS NOTICES		••	••	2126
LAND				
Authorising Native Declaring a State I		gage	••	2118 2117
Excepting from Op	peration of	of Section	n 117 of	"The
Native Land Co	irt Act, 1	894"		2118
Set apart for State				2117
Terms and Conditi	ons of Sa	le and L	ease of '	Ų
Allotments	••	••	••	2119
LAND TRANSFER ACT N	OTICES		••	2141
MINING NOTICES	• •			2140
MISCELLANEOUS				
Altering Date of 1			illors, a	and of
Annual Meeting,	$\mathbf{Hobson}$	County	••	2118
Amending Dues an				
Auckland Provinci	al Indust	rial Asso	ciation	
porated	••	••	••	2118
Bonuses			••	2124
Civil Service Senio				2125
Examination for M Letters of Naturali	ine-man	agers, ac		2123
Notice of Election	of Mon	sueu shor of F	Sourd of	2123 f Con-
ciliation for Well	lington D	istrict	Juanu U	. 2121
Notices to Mariner				. 2123
Notice under "The		ned Land	ls Act. 1	894" 2125
Notice under "The				
tion Act, 1894"		••		2125
Notice under "The	e Victoria	College	Act, 189	7" 2125
Officiating Minister	rs	•• -	••	2125
Proposed Loan	• •	••	••	2123
Railway Traffic Re	turns	••	••	2134
Special Orders	<b>-</b>	••	••	2122
Subsidies to Public	Librarie	s	••	2123
Tenders	••	••	••	2123
NATIVE LAND COURT NO	OTICES	••		2139
PRIVATE ADVERTISEMENT	r		••	2142
				2122

By Authority: JOHN MACKAY, Government Printer, Wellington.